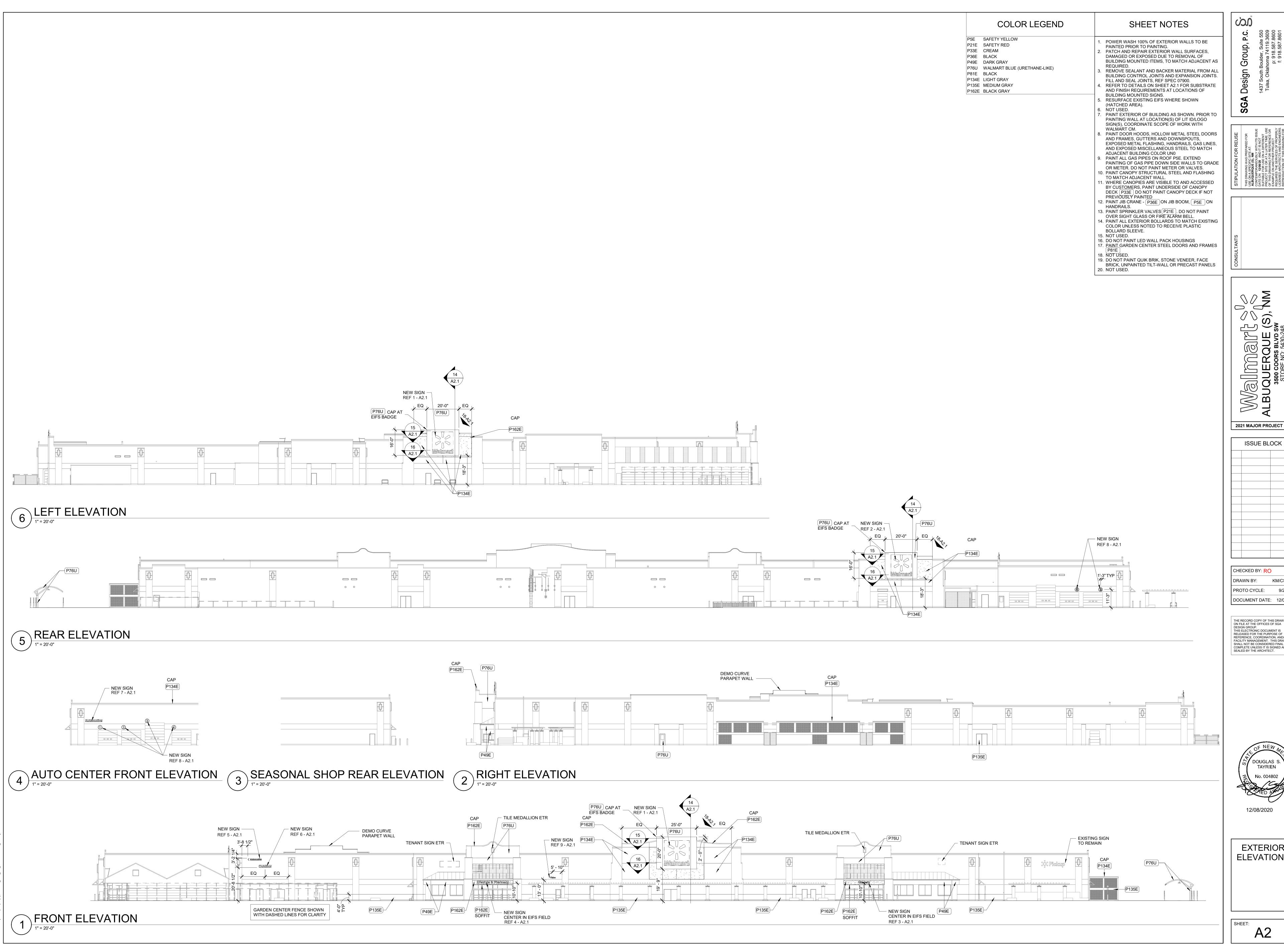
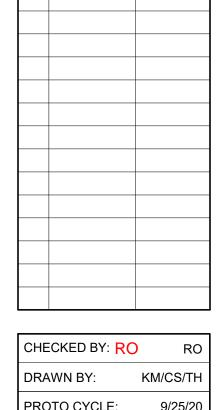

ADMINISTRATIVE	
FILE #PROJ	ECT #
· · · · · · · · · · · · · · · · · · ·	
	<i>a</i> .
APPROVED BY	DATE



2021 MAJOR PROJECT



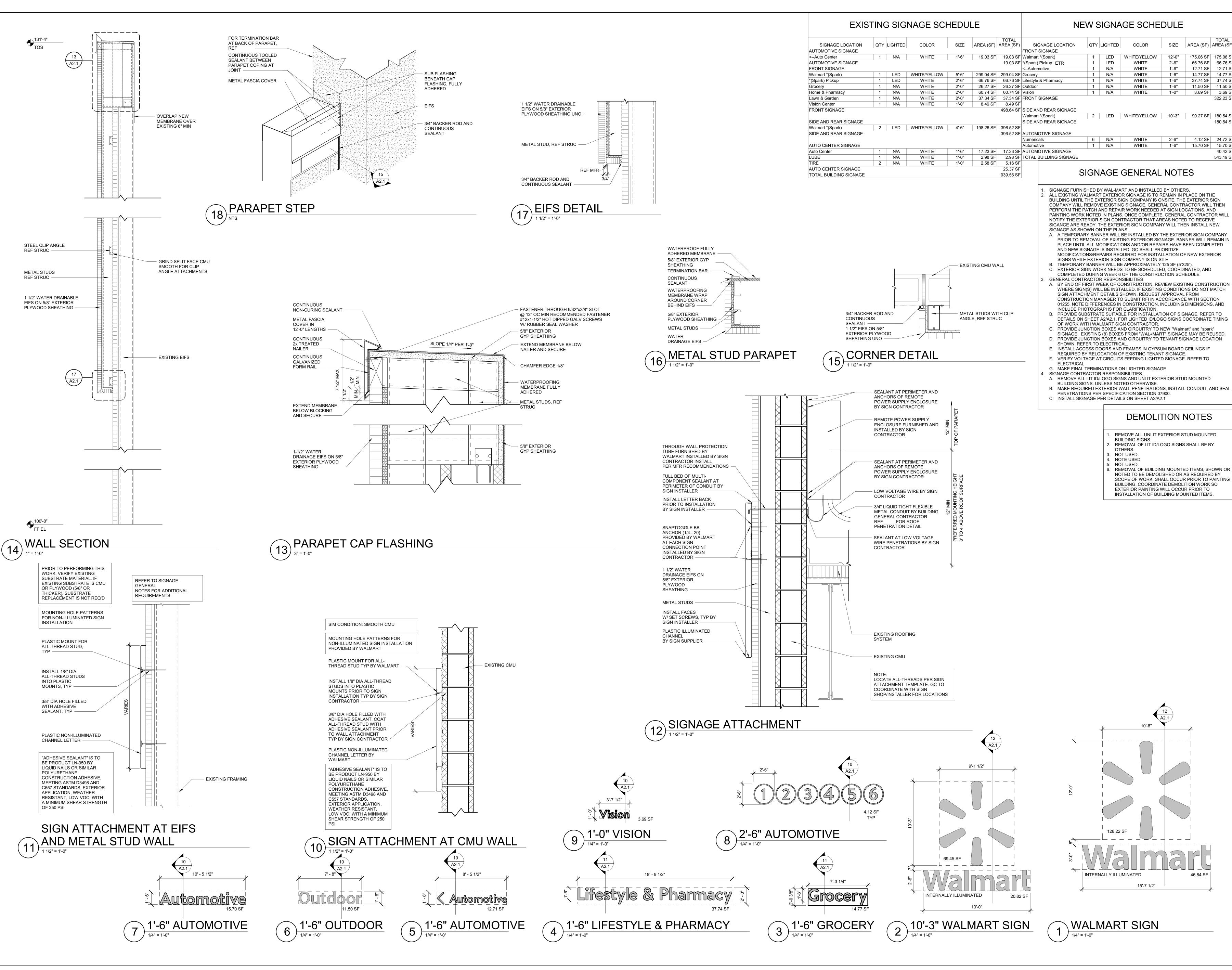
DOCUMENT DATE: 12/08/20 THE RECORD COPY OF THIS DRAWING IS ON FILE AT THE OFFICES OF SGA DESIGN GROUP.
THIS ELECTRONIC DOCUMENT IS RELEASED FOR THE PURPOSE OF REFERENCE, COORDINATION, AND/OR FACILITY MANAGEMENT. THIS DRAWING SHALL NOT BE CONSIDERED FINAL OR COMPLETE UNLESS IT IS SIGNED AND SEALED BY THE ARCHITECT.





**EXTERIOR** 

**ELEVATIONS** 



**NEW SIGNAGE SCHEDULE** QTY LIGHTED COLOR SIZE AREA (SF) AREA (SF) 175.06 SF | 175.06 S 66.76 SF 66.76 SI WHITE 2'-6"

180.54 S

40.42 SI

543.19 SF

4.12 SF 24.72 S

15.70 SF 15.70 S

WHITE

WHITE

WHITE

2'-6"

**DEMOLITION NOTES** 

REMOVE ALL UNLIT EXTERIOR STUD MOUNTED

REMOVAL OF LIT ID/LOGO SIGNS SHALL BE BY

REMOVAL OF BUILDING MOUNTED ITEMS, SHOWN OR

SCOPE OF WORK, SHALL OCCUR PRIOR TO PAINTING

NOTED TO BE DEMOLISHED OR AS REQUIRED BY

BUILDING. COORDINATE DEMOLITION WORK SO

EXTERIOR PAINTING WILL OCCUR PRIOR TO

INSTALLATION OF BUILDING MOUNTED ITEMS.

10'-8"

15'-7 1/2"

128.22 SF

BUILDING SIGNS.

NOT USED.

NOTE USED.

. NOT USED.

1'-6"

1'-6" 12.71 SF 12.71 SF 14.77 SF 14.77 SF 1'-6" 37.74 SF 37.74 SF 1'-6" 11.50 SF 11.50 SF 1'-0" 3.69 SF 3.69 SF 322.23 SF

2021 MAJOR PROJECT

ISSUE BLOCK CHECKED BY: RO RO/AVT

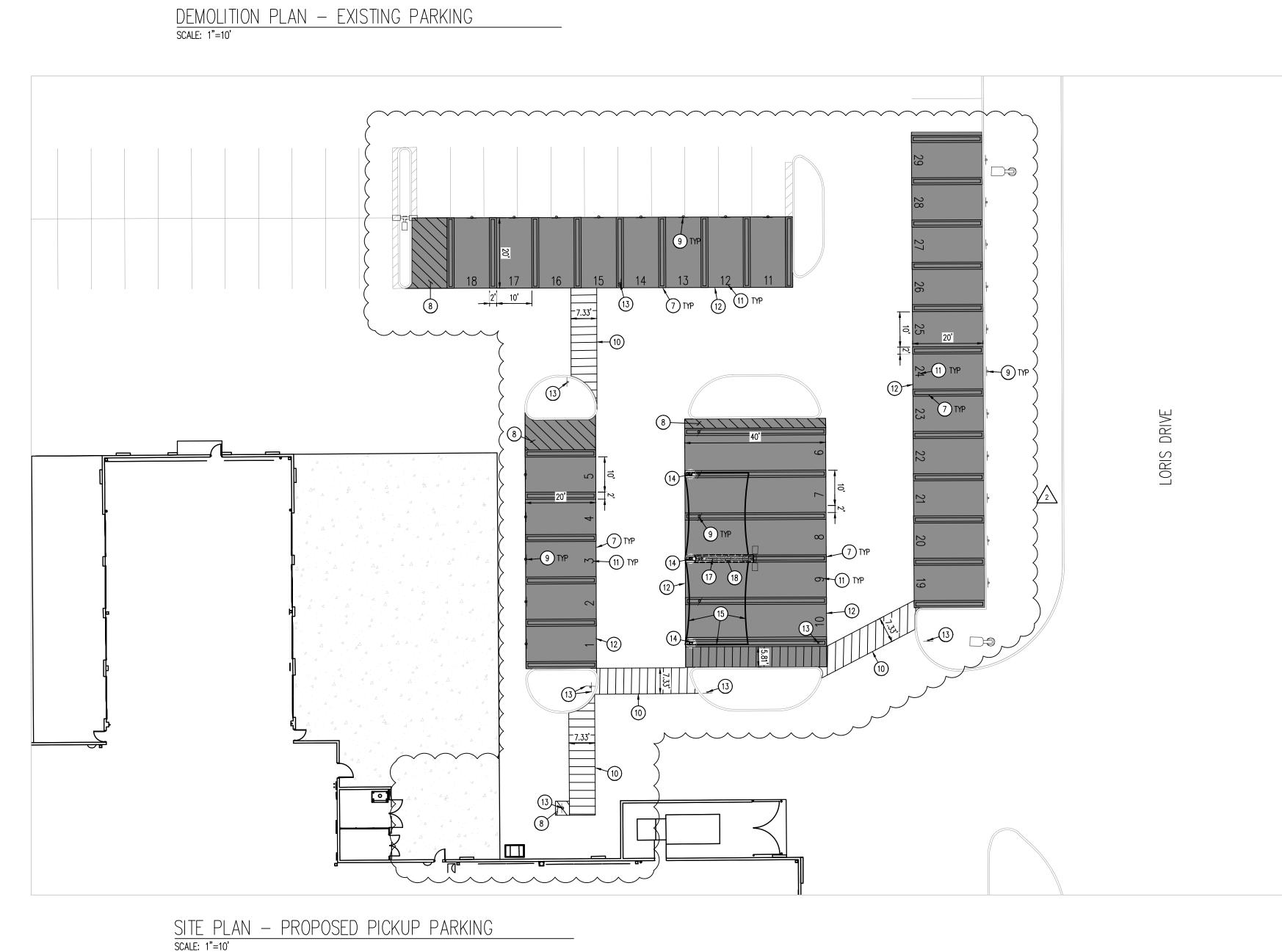
CS/TH DRAWN BY: PROTO CYCLE: DOCUMENT DATE: 12/08/20 THE RECORD COPY OF THIS DRAWING IS

ON FILE AT THE OFFICES OF SGA DESIGN GROUP.
THIS ELECTRONIC DOCUMENT IS RELEASED FOR THE PURPOSE OF REFERENCE, COORDINATION, AND/OR FACILITY MANAGEMENT. THIS DRAWIN SHALL NOT BE CONSIDERED FINAL OR COMPLETE UNLESS IT IS SIGNED AND SEALED BY THE ARCHITECT.



**EXTERIOR** DETAILS

A2.1



DEMOLITION NOTES

1. THE CONTRACTOR IS RESPONSIBLE FOR THE DEMOLITION, REMOVAL, AND DISPOSAL (IN A LOCATION APPROVED BY ALL GOVERNING AUTHORITIES) ALL STRUCTURES, PADS, WALLS, FLUMES, FOUNDATIONS, PARKING, DRIVES, DRAINAGE STRUCTURES, UTILITIES, ETC., SUCH THAT THE IMPROVEMENTS SHOWN ON THE PROPOSED PLANS CAN BE CONSTRUCTED. ALL FACILITIES TO BE REMOVED SHALL BE UNDERCUT TO SUITABLE MATERIAL AND BROUGHT TO GRADE WITH SUITABLE COMPACTED FILL MATERIAL PER THE SPECIFICATIONS. PRIOR TO DEMOLITION OCCURRING, ALL EROSION CONTROL DEVICES ARE TO BE INSTALLED.

THE CONTRACTOR IS RESPONSIBLE FOR REMOVING ALL DEBRIS FROM THE SITE AND DISPOSING THE DEBRIS IN A LAWFUL MANNER. THE CONTRACTOR IS RESPONSIBLE FOR OBTAINING ALL PERMITS REQUIRED FOR DEMOLITION AND DISPOSAL.
 THE CONTRACTOR SHALL COORDINATE WITH RESPECTIVE UTILITY COMPANIES PRIOR TO THE REMOVAL

AND/OR RELOCATION OF UTILITIES. THE CONTRACTOR SHALL COORDINATE WITH THE UTILITY COMPANY CONCERNING PORTIONS OF WORK WHICH MAY BE PERFORMED BY THE UTILITY COMPANY THEMSELVES AND ANY FEES WHICH ARE TO BE PAID TO THE UTILITY COMPANY FOR THEIR SERVICES. THE CONTRACTOR IS RESPONSIBLE FOR PAYING ALL FEES AND CHARGES.

4. THE LOCATIONS OF ALL EXISTING UTILITIES SHOWN ON THIS PLAN HAVE BEEN DETERMINED FROM THE

BEST INFORMATION AVAILABLE AND ARE GIVEN FOR THE CONVENIENCE OF THE CONTRACTOR. THE ENGINEER ASSUMES NO RESPONSIBILITY FOR THEIR ACCURACY. PRIOR TO THE START OF ANY DEMOLITION ACTIVITY, THE CONTRACTOR SHALL NOTIFY THE UTILITY COMPANIES FOR MARKING ONSITE LOCATIONS OF EXISTING UTILITIES.

5. ALL EXISTING SEWERS, PIPING AND UTILITIES SHOWN ARE NOT TO BE INTERPRETED AS THE EXACT LOCATION, OR AS THE ONLY OBSTACLES THAT MAY OCCUR ON THE SITE. VERIFY EXISTING CONDITIONS AND PROCEED WITH CAUTION AROUND ANY ANTICIPATED FEATURES. GIVE NOTICE TO ALL UTILITY

COMPANIES REGARDING DESTRUCTION AND REMOVAL OF ALL SERVICE LINES AND CAP ALL LINES BEFORE PROCEEDING WITH THE WORK. UTILITIES DETERMINED TO BE ABANDONED AND LEFT IN PLACE SHALL BE GROUTED IF UNDER BUILDING.

6. CONTRACTOR MUST PROTECT THE PUBLIC AT ALL TIMES WITH FENCING, BARRICADES, ENCLOSURES, ETC., (AND OTHER APPROPRIATE BEST MANAGEMENT PRACTICES) AS APPROVED BY CITY AND OWNER. SHOULD REMOVAL AND/OR RELOCATION ACTIVITIES DAMAGE EXISTING FACILITIES TO REMAIN, THE CONTRACTOR SHALL PROVIDE NEW MATERIALS/ STRUCTURES IN ACCORDANCE WITH THE CONTRACT DOCUMENTS. EXCEPT

7. CONTRACTOR SHALL LIMIT SAW-CUT & PAVEMENT REMOVAL TO ONLY THOSE AREAS WHERE IT IS REQUIRED AS SHOWN ON THESE CONSTRUCTION PLANS, BUT IF ANY DAMAGE IS INCURRED ON ANY OF THE SURROUNDING PAVEMENT, ETC. THE CONTRACTOR SHALL BE RESPONSIBLE FOR IT'S REMOVAL AND

FOR MATERIALS DESIGNED TO BE RELOCATED ON THIS PLAN, ALL OTHER CONSTRUCTION MATERIALS SHALL BE NEW. DAMAGE TO ALL EXISTING CONDITIONS TO REMAIN WILL BE REPLACED AT CONTRACTOR'S

8. IT IS THE CONTRACTORS RESPONSIBILITY TO CONTACT THE VARIOUS UTILITY COMPANIES WHICH MAY HAVE BURIED OR AERIAL UTILITIES WITHIN OR NEAR THE CONSTRUCTION AREA BEFORE COMMENCING WORK. THE CONTRACTOR SHALL PROVIDE 72 HOURS MINIMUM NOTICE TO ALL UTILITY COMPANIES PRIOR TO BEGINNING

CONSTRUCTION.

9. ALL EXISTING UTILITIES SHOWN ARE LOCATED ACCORDING TO THE INFORMATION AVAILABLE TO THE ENGINEER AT THE TIME THE DRAWINGS WERE PREPARED AND HAVE NOT BEEN INDEPENDENTLY VERIFIED BY THE OWNER OR THE ENGINEER. GUARANTEE IS NOT MADE THAT ALL EXISTING UNDERGROUND UTILITIES ARE SHOWN OR THAT THE LOCATION OF THOSE SHOWN ARE ACCURATE. FINDING THE ACTUAL LOCATION OF ANY EXISTING UTILITIES IS THE CONTRACTOR'S RESPONSIBILITY AND SHALL BE DONE BEFORE HE COMMENCES ANY WORK IN THE VICINITY. FURTHERMORE, THE CONTRACTOR SHALL BE SOLELY RESPONSIBLE FOR ANY AND ALL DAMAGE DUE TO THE CONTRACTORS FAILURE TO EXACTLY LOCATE AND PRESERVE ANY AND ALL UNDERGROUND UTILITIES. THE OWNER OR ENGINEER WILL ASSUME NO LIABILITY FOR ANY DAMAGES SUSTAINED OR COST INCURRED BECAUSE OF THE OPERATIONS IN THE VICINITY OF EXISTING UTILITIES OR STRUCTURES, NOR FOR TEMPORARY BRACING AND SHORING OF SAME. IF IT IS NECESSARY TO SHORE, BRACE, SWING OR RELOCATE A UTILITY, THE UTILITY COMPANY OR DEPARTMENT AFFECTED

UTILITIES OR STRUCTURES, NOR FOR TEMPORARY BRACING AND SHORING OF SAME. IF IT IS NECESSARY TO SHORE, BRACE, SWING OR RELOCATE A UTILITY, THE UTILITY COMPANY OR DEPARTMENT AFFECTED SHALL BE CONTACTED BY THE CONTRACTOR AND THEIR PERMISSION OBTAINED REGARDING THE METHOD TO USE FOR SUCH WORK.

10. THE CONTRACTOR SHALL HAVE AVAILABLE AT THE JOB SITE AT ALL TIMES ONE COPY OF THE CONTRACT DOCUMENTS INCLUDING PLANS, SPECIFICATIONS, COPIES OF ANY REQUIRED CONSTRUCTION PERMITS, AND

EROSION CONTROL PLANS AND INSPECTION REPORTS (SWPPP).

11. ANY DISCREPANCIES ON THE DRAWINGS SHALL BE IMMEDIATELY BROUGHT TO THE ATTENTION OF THE OWNER/ENGINEER BEFORE COMMENCING WORK. NO FIELD CHANGES OR DEVIATIONS FROM DESIGN ARE TO BE MADE WITHOUT PRIOR APPROVAL OF THE OWNER AND NOTIFICATION TO THE ENGINEER. NO CONSIDERATION WILL BE GIVEN TO CHANGE ORDERS FOR WHICH THE OWNER AND ENGINEER WERE NOT CONTACTED PRIOR TO CONSTRUCTION OF THE AFFECTED ITEM.

12. CONTRACTOR SHALL COMPLY TO THE FULLEST EXTENT WITH THE LATEST OSHA STANDARDS FOR EXCAVATION AND TRENCHING PROCEDURES. CONTRACTOR SHALL USE SUPPORT SYSTEMS, SLOPING, BENCHING, ETC. AS NECESSARY FOR THESE OPERATIONS, AND SHALL COMPLY WITH ALL OSHA PERFORMANCE CRITERIA.

13. DO NOT INTERRUPT EXISTING UTILITIES SERVICING FACILITIES OCCUPIED AND USED BY THE OWNER OR OTHERS DURING OCCUPIED HOURS EXCEPT WHEN SUCH INTERRUPTIONS HAVE BEEN AUTHORIZED IN WRITING BY THE OWNER AND THE LOCAL MUNICIPALITIES. INTERRUPTIONS SHALL ONLY OCCUR AFTER ACCEPTABLE TEMPORARY SERVICE HAS BEEN PROVIDED.

ANY RECYCLED MATERIAL TO BE STOCKPILED ON THE SITE SHALL BE STORED IN AS SMALL AN AREA AS PRACTICAL AND THE LOCATION OF ANY STOCKPILE SHALL BE WELL CLEAR OF THE BUILDING PAD AREA AND THE LOCATION MUST BE PRE—APPROVED BY THE ENGINEER AND OWNER PRIOR TO STOCKPILING.
 QUANTITIES SHOWN HERE ARE APPROXIMATE AND ARE PROVIDED FOR CONVENIENCE ONLY AND NOT FOR

BID PURPOSES. CONTRACTOR SHALL VERIFY QUANTITIES NECESSARY TO DEMO FACILITIES SHOWN.

16. ASBESTOS OR HAZARDOUS MATERIAL, IF FOUND ON SITE, SHALL BE REMOVED BY A LICENSED HAZARDOUS MATERIAL CONTRACTOR. REFERENCE ARCHITECTURAL PLANS FOR LIMITS OF BUILDING DEMOLITION.

SITE NOTES

ALL WORK AND MATERIALS SHALL COMPLY WITH ALL CITY/COUNTY REGULATIONS AND CODES AND O.S.H.A. STANDARDS.
 CONTRACTOR SHALL REFER TO THE ARCHITECTURAL PLANS FOR EXACT LOCATIONS AND DIMENSIONS OF VESTIBULES, SLOPE PAVING, SIDEWALKS, EXIT PORCHES, TRUCK DOCKS, PRECISE BUILDING DIMENSIONS AND EXACT BUILDING UTILITY ENTRANCE LOCATIONS.

ALL DIMENSIONS ARE TO THE FACE OF CURB UNLESS OTHERWISE NOTED.
 EXISTING STRUCTURES WITHIN CONSTRUCTION LIMITS ARE TO BE ABANDONED, REMOVED OR RELOCATED AS NECESSARY. ALL COST SHALL BE INCLUDED IN BASE BID.
 CONTRACTOR SHALL BE RESPONSIBLE FOR ALL RELOCATIONS, (UNLESS OTHERWISE NOTED ON PLANS) INCLUDING BUT NOT LIMITED TO, ALL UTILITIES, STORM DRAINAGE, SIGNS, TRAFFIC SIGNALS & POLES, ETC. AS REQUIRED. ALL WORK SHALL BE IN ACCORDANCE WITH GOVERNING AUTHORITIES REQUIREMENTS AND

PROJECT SITE WORK SPECIFICATIONS AND SHALL BE APPROVED BY SUCH. ALL COST SHALL BE INCLUDED IN BASE BID.

6. THE SITE WORK FOR THIS PROJECT SHALL MEET OR EXCEED "THE SITE SPECIFIC SPECIFICATIONS".

	PICKUP EXTERIOR SIGN SCHEDULE				
	DESCRIPTION	DIMENSIONS	QUANTITY		
	WAITING SPACES LEFT	18 X 24	Х		
	WAITING SPACES RIGHT	18 X 24	Х		
	WAITING SPACES AHEAD	18 X 24	Х		
	RESERVED WAITING	18 X 24	Х		
	PICKUP LEFT PHARMACY RIGHT	18 X 24	Х		
	PICKUP RIGHT PHARMACY LEFT	18 X 24	Х		
	STOP THANKS FOR ORDERING	18 X 36	X		
	PICKUP HOURS	18 X 36	X		
	RESERVED	18 X 18	29		
	PHONE NUMBER	8 X 18	29		
	VERTICAL PICKUP	18 X 36	29		
_	PICKUP LEFT	18 X 24	2		
	PICKUP AHEAD	18 X 24	4		
	PICKUP RIGHT	18 X 24	2		

ALL PICKUP WAYFINDING AND STALL SIGNS ARE WALMART SUPPLIED AND CONTRACTOR INSTALLED. CONTRACTOR TO PLACE SIGN ORDER AT LEAST 3 WEEKS IN ADVANCE. ORDER SHALL BE SENT VIA EMAIL TO GETTY THOMAS (Getty.Thomas@walmart.com) AND BRAD KEENER (Bradley.Keener@walmart.com). REQUEST SHALL CONTAIN A DELIVERY ADDRESS, DESIRED DELIVERY DATE, AND ANY SITE SPECIFIC SIGN SIZE AND/OR COLORS BASED ON APPROVED PLANS.

PARKING CALCULATIONS					
EXISTING STALL COUNT (OVERALL SITE)	998 STANDARD STALLS	8 PICKUP STALLS			
	STANDARD STALLS ADDED	PICKUP STALLS ADDED			
EXISTING LOCATION	10 STANDARD STALLS	LOSS OF 8 PICKUP STALLS			
NEW LOCATION	LOSS OF 46 STANDARD STALLS	29 PICKUP STALLS			
PROPOSED STALL COUNT (OVERALL SITE)	962 STANDARD STALLS	21 PICKUP STALLS			
TOTAL PARKING REQUIRED (W/BUS CREDIT)	859				
TOTAL STALLS PROVIDED (STANDARD & PICKUP)	983				



KEY MAF

LEGEN

EXISTING ASPHALT PAVEMENT TO REMAIN

EXISTING CONCRETE PAVEMENT TO REMAIN

PROPOSED ASPHALT

EXISTING ASPHALT TO BE REMOVED

SEAL COAT LIMITS

PROPOSED SIGN

PROPOSED UNDERGROUND ELECTRIC TO CANOPY

PROPOSED SAW CUT LINE

EXISTING SIGHT LIGHT

2

## SITE & DEMOLITION SCHEDULE

- EXISTING WALMART BUILDING TO REMAIN.
   EXISTING CONCRETE PAVEMENT TO REMAIN.
- EXISTING ASPHALT PAVEMENT TO REMAIN.

   EXISTING STRIPING TO REMAIN.
- 4 EXISTING STRIPING TO REMAIN.
  5 EXISTING STRIPING TO BE REMOVED.
- 6 EXISTING CURB AND GUTTER TO REMAIN.
- PROPOSED 4" WDE, SOLID YELLOW PARKING LOT STRIPING.

  8 PROPOSED 4" WDE, SOLID YELLOW PARKING LOT STRIPING, 2' O.C. @ 45' WITH 4" PERIMETER STRIPE.
- 9 PROPOSED PICKUP SIGNAGE, SIGN POST, AND BOLLARD (REF SITE DETAILS).
- NEW CROSSWALK MARKINGS 6" WIDE PAINTED WHITE STRIPING PARALLEL TO DIRECTION OF TRAFFIC AT 2'-0" O.C. AND (1)-8" WHITE STRIPE PERPENDICULAR ON BOTH ENDS UNLESS NOTED OTHERWISE. SEE SITE PLAN FOR DIMENSIONS (REF SITE DETAILS).
- PROPOSED PICKUP NUMBER PAVEMENT MARKING (REF SITE DETAILS).
- 12) PROPOSED SEAL COAT OVER EXISTING PAVEMENT.
- PROPOSED PEDESTRIAN CROSSING SIGNAGE AND BOLLARD BASE. MATCH EXISTING PEDESTRIAN CROSSING SIGNAGE ON SITE (R1-5B OR W11-2 & W16-7P).
- PROPOSED CANOPY FOOTING (REF ARCHITECTURAL DRAWINGS).

  PROPOSED 18' RELOCATED CANOPY (REF ARCHITECTURAL DRAWINGS).
- PROPOSED 18' RELOCATED CANOPY (REF ARCHITECTURAL DRAWINGS).

  16 EXISTING ASPHALT TO BE REMOVED.

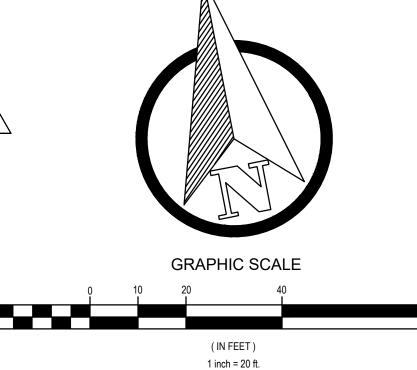
PROPOSED ELECTRIC LINE TO CANOPY. (REF ARCHITECTURAL DRAWINGS)

PROPOSED ASPHALT PATCH. (REF SITE DETAILS)

CAUTION — NOTICE TO CONTRACTOR

1. ALL UTILITY LOCATIONS SHOWN ARE BASED ON MAPS PROVIDED BY THE APPROPRIATE UTILITY COMPANY AND FIELD SURFACE EVIDENCE AT THE TIME OF SURVEY AND IS TO BE CONSIDERED AN APPROXIMATE LOCATION ONLY. IT IS THE CONTRACTOR'S RESPONSIBILITY TO FIELD VERIFY THE FIELD LOCATION OF ALL UTILITIES, PUBLIC OR PRIVATE, WHETHER SHOWN ON THE PLANS OR NOT, PRIOR TO CONSTRUCTION. REPORT ANY DISCREPANCIES TO THE ENGINEER PRIOR TO CONSTRUCTION.


2. WHERE A PROPOSED UTILITY CROSSES AN EXISTING UTILITY, IT IS THE CONTRACTOR'S RESPONSIBILITY TO FIELD VERIFY THE HORIZONTAL AND VERTICAL LOCATION OF SUCH EXISTING UTILITY, EITHER THROUGH POTHOLING OR ALTERNATIVE METHOD. REPORT INFORMATION TO THE ENGINEER PRIOR TO CONSTRUCTION.



PROPOSED PICKUP DEMOLITION & SITE PLAN

CS2

1755 Telstar Drive, Suite 107 Colorado Springs, CO 80920 719.900.7220 GallowayUS.com





ALBUQUERQUE (S),

3500 COORS BLVD S

STORE NO: 05430-24

STORE NO: 05430-24

ADD #1 02/16/21

 $\sqrt{3}$  CCD # 03/01/21

CHECKED BY: RCJ
DRAWN BY: DJS
PROTO CYCLE: 09/25/20
DOCUMENT DATE: 01/21/21

SIGNAGE & STRIPING SCHEDULE NOTES

- PROPOSED PICKUP PICKUP SIGNAGE, LEFT. SEE DETAIL SHEET C3 FOR SIGNAGE AND LOCATION DETAILS.
- PROPOSED PICKUP PICKUP SIGNAGE, STRAIGHT. SEE DETAIL SHEET C3 FOR SIGNAGE AND LOCATION DETAILS.
- PROPOSED PICKUP PICKUP SIGNAGE, RIGHT. SEE DETAIL SHEET C3 FOR SIGNAGE AND LOCATION DETAILS.
- EXISTING PICKUP SIGNAGE TO BE REMOVED AND PROPERLY DISPOSED OF. POST AND BASE TO BE REUSED AND LEFT IN PLACE.
- 5 EXISTING PICKUP SIGNAGE TO BE REMOVED AND PROPERLY DISPOSED OF.
- 6 PROPOSED SEAL COAT OVER EXISTING PAVEMENT MARKINGS.

SITE SIGNAGE LEGEND

PROPOSED PATH OF TRAVEL FOR PICKUP CUSTOMER.


SITE SIGNAGE NOTES

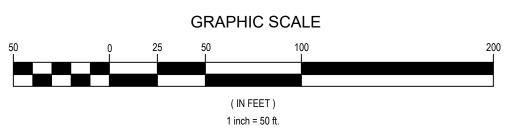
THIS PLAN WAS PREPARED BASED ON AN AERIAL CAPTURED 03/26/2016. THIS
PLAN IS FOR ILLUSTRATIVE PURPOSES ONLY. ACTUAL FIELD CONDITIONS MAY
VARY SIGNIFICANTLY FROM THIS DRAWING.


2. REFERENCE SITE DETAILS FOR SIGN LOCATION & VESTIBULE CROSSWALK DETAILS FOR SITE SIGNAGE OFFSETS.

Г				1
	PICKUP EXTERIOR SIGN SCHEDULE			
	DESCRIPTION	DIMENSIONS	QUANTITY	
	WAITING SPACES LEFT	18 X 24	Х	
	WAITING SPACES RIGHT	18 X 24	Х	
Ī	WAITING SPACES AHEAD	18 X 24	Х	
Ī	RESERVED WAITING	18 X 24	Х	
Ī	PICKUP LEFT PHARMACY RIGHT	18 X 24	Х	
Ī	PICKUP RIGHT PHARMACY LEFT	18 X 24	Х	
	STOP THANKS FOR ORDERING	18 X 36	X	
Ĭ	PICKUP HOURS	18 X 36	X	$\frac{1}{2}$
٦	RESERVED	18 X 18	29	
ľ	PHONE NUMBER	8 X 18	29	
Ī	VERTICAL PICKUP	18 X 36	29	
	PICKUP LEFT	18 X 24	2	
	PICKUP AHEAD	18 X 24	4	$)$ $\triangle$
*	PICKUP RIGHT	18 X 24	2	
_			•	

ALL PICKUP WAYFINDING AND STALL SIGNS ARE WALMART SUPPLIED AND CONTRACTOR INSTALLED. CONTRACTOR TO PLACE SIGN ORDER AT LEAST 3 WEEKS IN ADVANCE. ORDER SHALL BE SENT VIA EMAIL TO GETTY THOMAS (Getty.Thomas@walmart.com) AND BRAD KEENER (Bradley.Keener@walmart.com). REQUEST SHALL CONTAIN A DELIVERY ADDRESS, DESIRED DELIVERY DATE, AND ANY SITE SPECIFIC SIGN SIZE AND/OR COLORS BASED ON APPROVED PLANS.









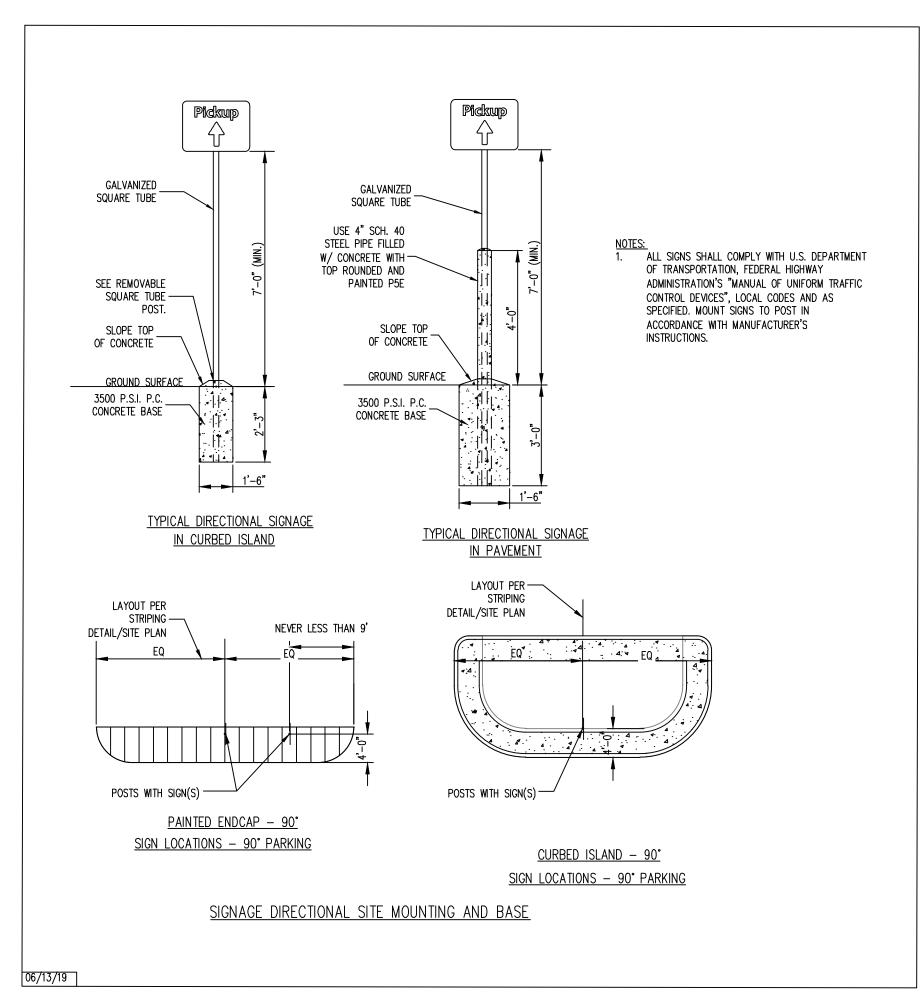
2021 MAJOR PROJECT ISSUE BLOCK PR #1 01/21/21

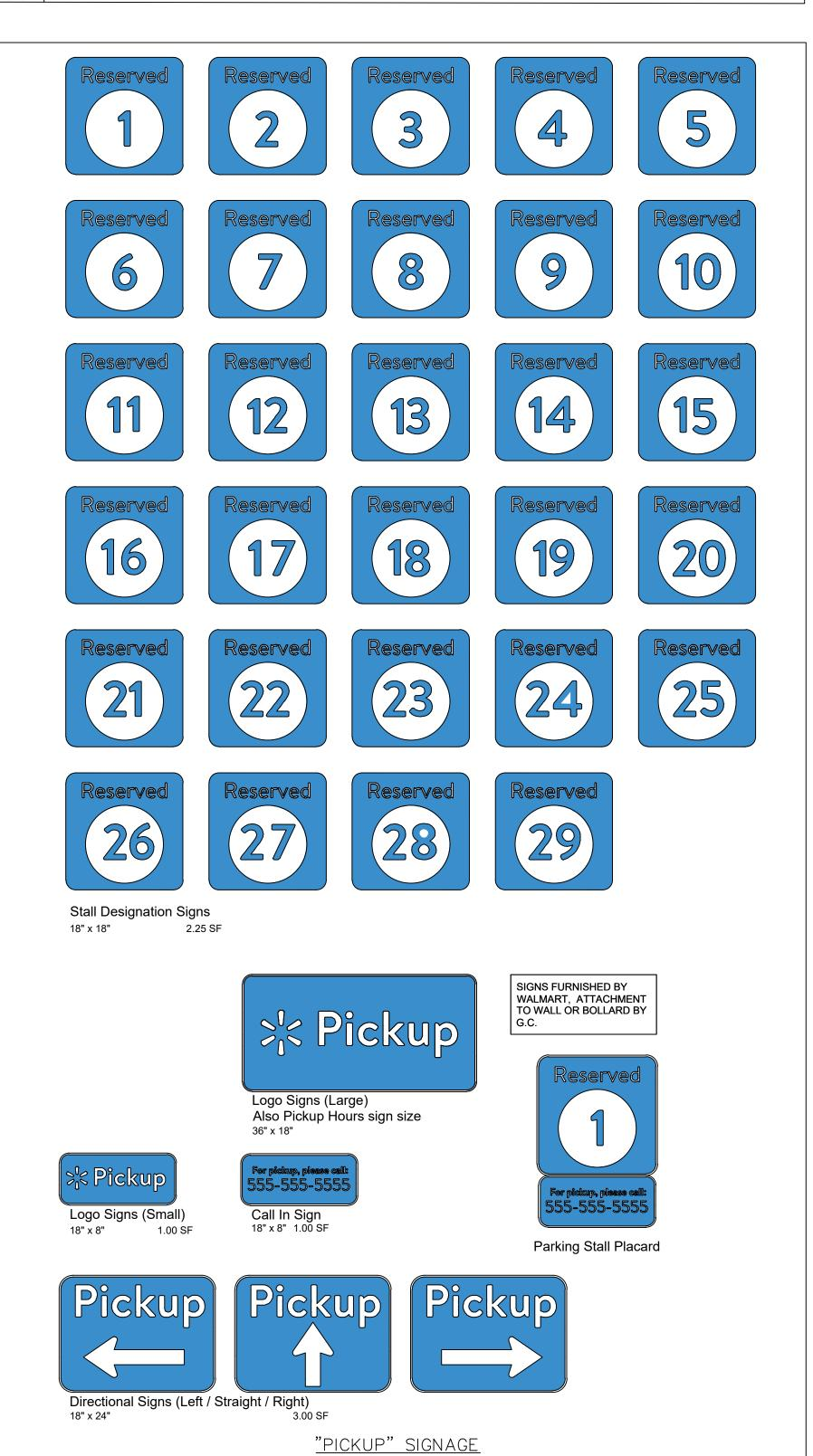
CCD # 03/01/21

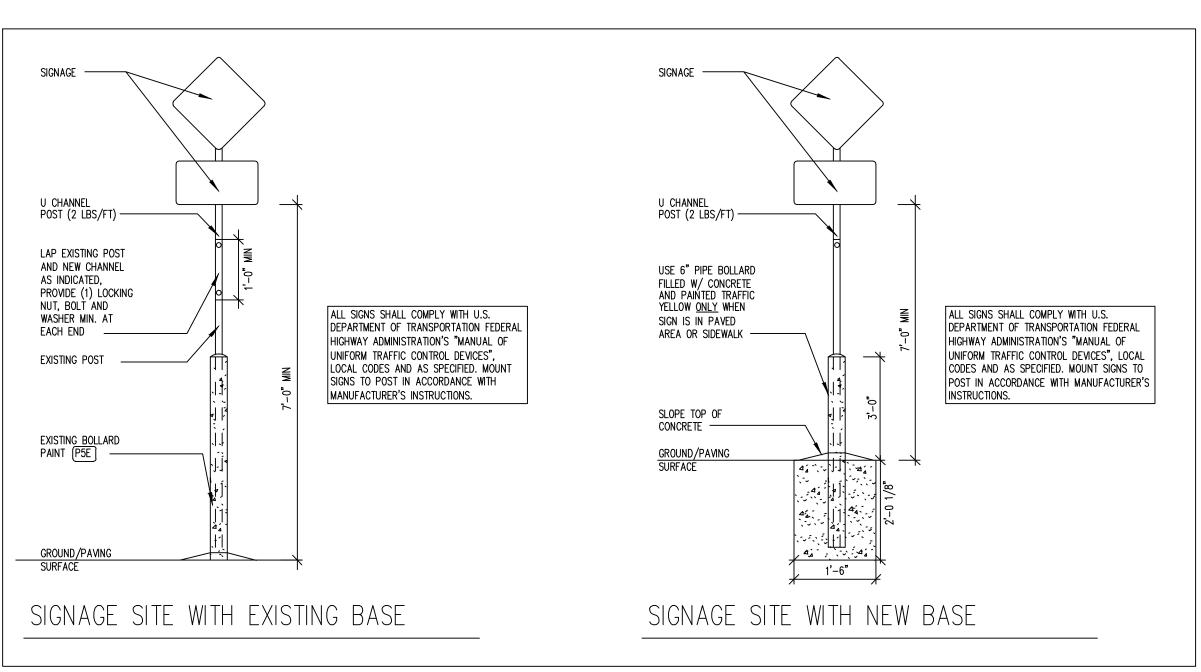
PROTO CYCLE: 09/25/20 DOCUMENT DATE: 01/21/21

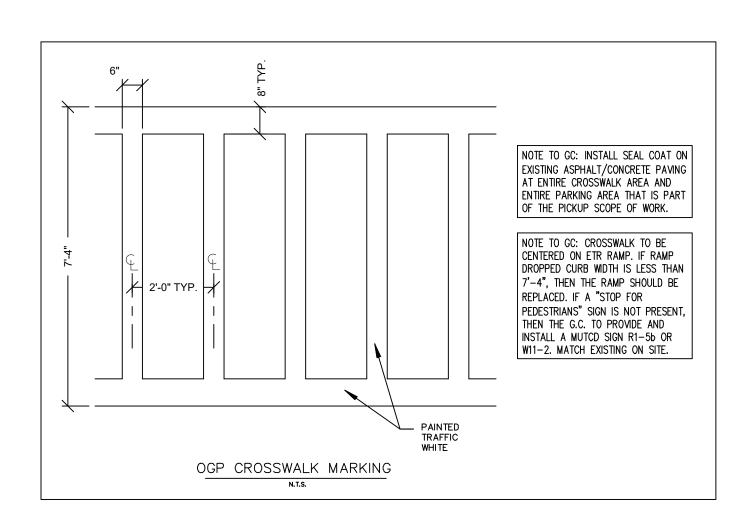
SITE SIGNAGE PLAN

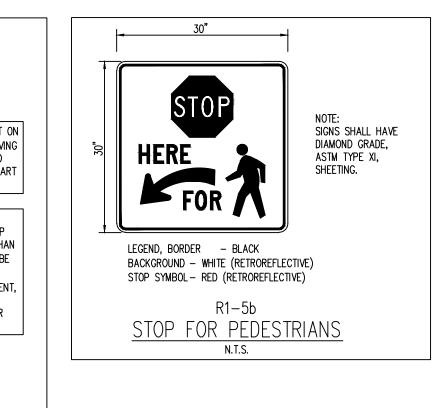
CS3




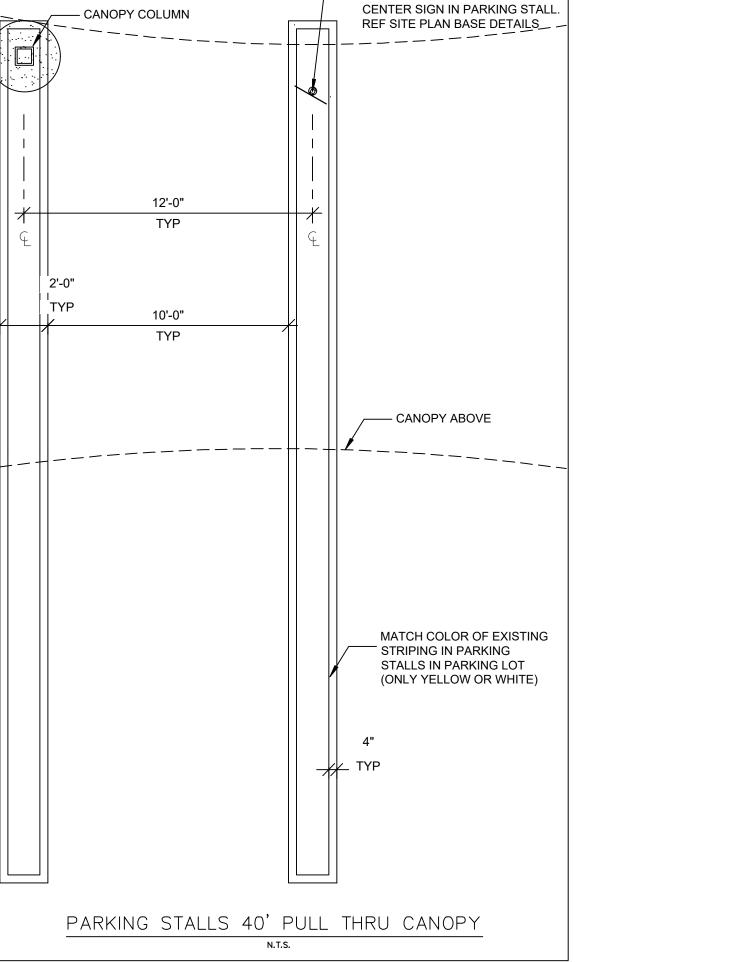


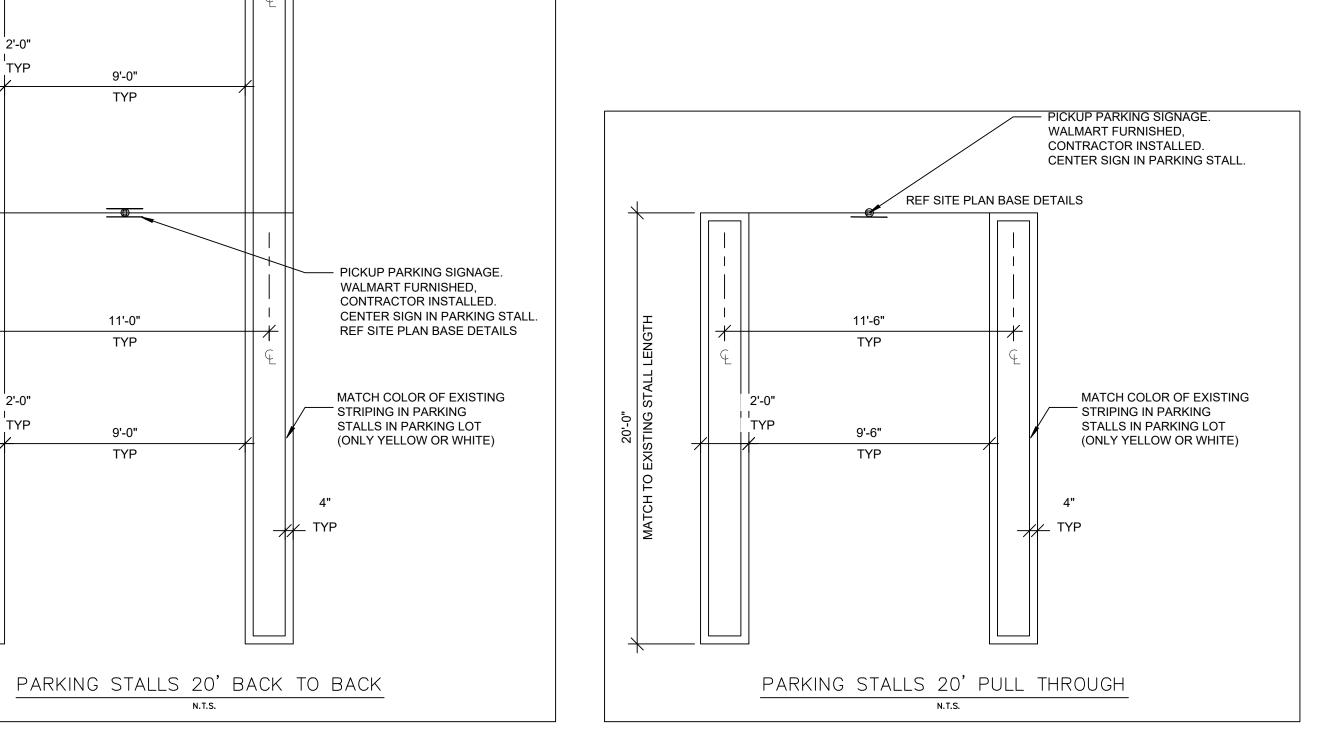


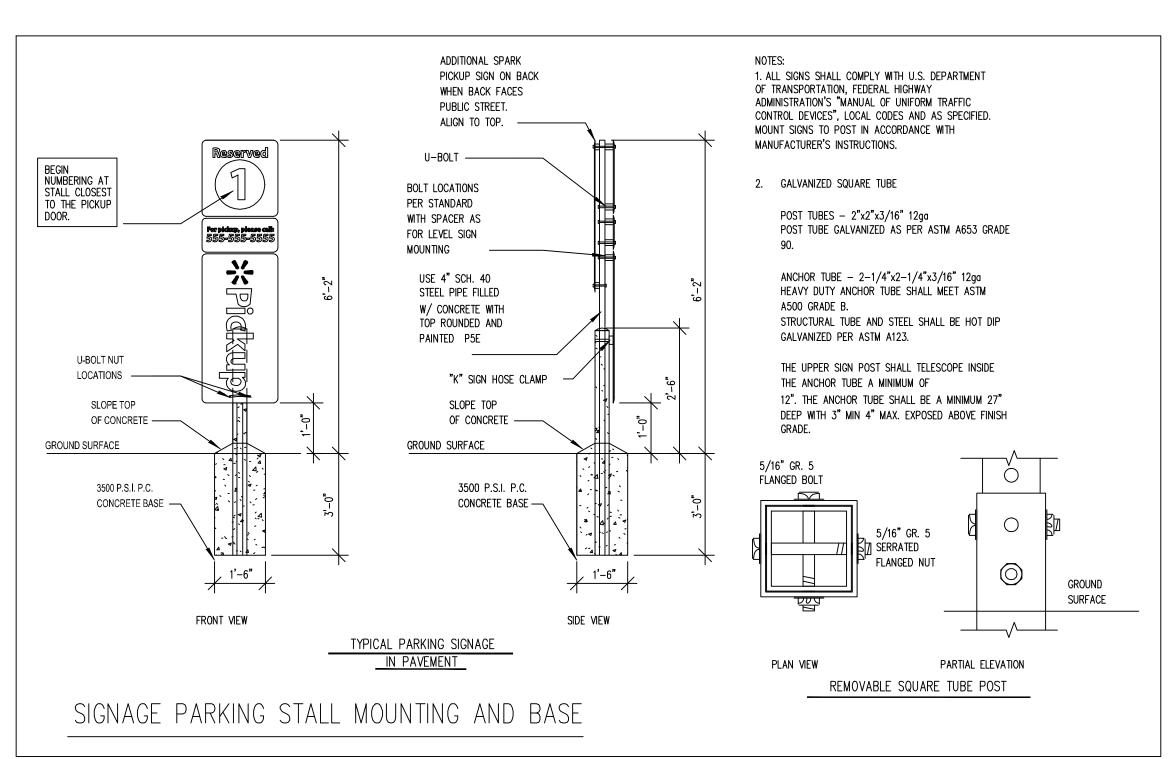














11'-0"

11'-0"

9'-0"

TYP

 $\sim$ SITE **DETAILS** 

Gaillow

Malmare ?

2021 MAJOR PROJECT

ISSUE BLOCK

CHECKED BY:

PROTO CYCLE: 09/25/20

DOCUMENT DATE: 01/21/21

DRAWN BY:

CS4