# 



### SITE AND DEMOLITION LEGEND

### REFERENCE DETAIL SHEET

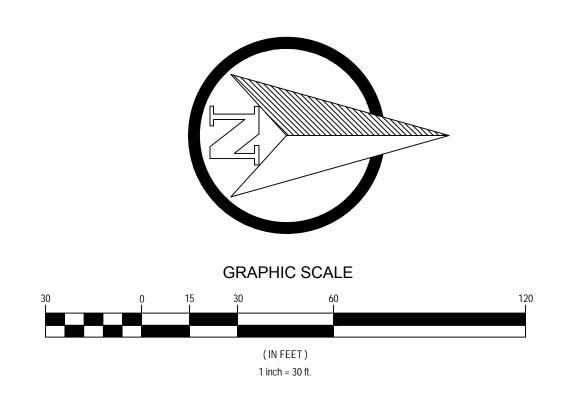
- A EXISTING PEDESTRIAN CROSSING SIGN TO BE REMOVED.
- B EXISTING STOP SIGN TO BE REMOVED.
- © EXISTING SIGN POST, BASE, AND BOLLARD BASE (WHERE APPLICABLE) TO BE REMOVED.
- D EXISTING SIGN POST AND BASE TO REMAIN. BOLLARD (WHERE APPLICABLE) TO BE RE-PAINTED.
- (E) EXISTING CROSSWALK STRIPING TO BE REMOVED.
- (F) EXISTING YIELD PAVEMENT MARKING TO BE REMOVED.
- G EXISTING CENTERLINE STRIPING TO BE REMOVED
- H EXISTING SITE LIGHT TO REMAIN.
- J EXISTING SOLID DOUBLE YELLOW STRIPING TO BE REMOVED.
- (K) EXISTING STOP SIGN TO REMAIN.
- L EXISTING STOP BAR AND STOP TEXT PAVEMENT MARKINGS TO REMAIN.
- (M) EXISTING STOP BAR AND STOP TEXT PAVEMENT MARKING TO BE REMOVED.
- N EXISTING ARROW PAVEMENT MARKINGS TO BE REMOVED.
- P EXISTING FIRE LANE STRIPING TO REMAIN.
- Q EXISTING ARROW PAVEMENT MARKINGS TO REMAIN.
- R NEW "STOP HERE FOR PEDESTRIANS" (R1-5B) SIGN.
- S NEW 30"X30" STOP SIGN.
- T NEW 36"X36" STOP SIGN.
- U NEW SIGN MOUNTING AND BASE WITH BOLLARD.

V NEW STOP TEXT AND STOP BAR PAVEMENT MARKINGS.

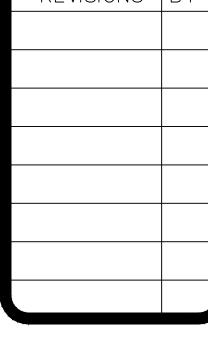
- W NEW 4" WIDE PAINTED YELLOW STRIPES AT 45" @ 2'-0" O.C.
- NEW CROSSWALK MARKINGS 6" WIDE PAINTED WHITE STRIPING PARALLEL TO DIRECTION OF TRAFFIC AT 2'-0" O.C. AND (1)-8" WHITE STRIPE PERPENDICULAR ON BOTH ENDS UNLESS NOTED OTHERWISE. ENTIRE CROSSWALK SHALL BE
- LIMITS OF SEAL COAT. APPLY SEAL COAT OVER WHERE STRIPING AND PAVEMENT MARKINGS WERE REMOVED AND WHERE NEW STRIPING AND PAVEMENT MARKINGS WILL BE APPLIED. APPLY NEW STRIPING AND PAVEMENT MARKINGS OVER SEAL
- Z NEW 4" WIDE PAINTED YELLOW STRIPES 6' LONG WITH 18' GAPS.
- (AA) NEW OPEN ARROW PAVEMENT MARKINGS.
- (BB) NEW SOLID ARROW PAVEMENT MARKINGS.
- (CC) NEW 4" WIDE DOUBLE SOLID YELLOW STRIPE.
- (DD) NEW SIGN MOUNTING AND BASE WITH BREAK AWAY POST.
- (EE) NEW SIGN MOUNTING AND BASE WITH DOUBLE BREAK AWAY POSTS.
- (FF) NEW FIRE LANE STRIPING.
- GG EXISTING PAVEMENT MARKINGS/STRIPING TO BE INSPECTED AND REVISED/REFRESHED TO MATCH CURRENT DETAILS/GUIDELINES.
- EXISTING VISIBILITY CONFLICT WITH SIGNAGE. CONTRACTOR SHALL TRIM LANDSCAPING AS REQUIRED TO CREATE UNOBSTRUCTED VIEW OF SIGNAGE.
- (JJ) NEW "ONCOMING TRAFFIC DOES NOT STOP" PLAQUE.
- (KK) NEW "TRAFFIC FROM LEFT DOES NOT STOP" PLAQUE.
- (LL) NEW "TRAFFIC FROM RIGHT DOES NOT STOP" PLAQUE.
- (MM) NEW "CROSS TRAFFIC DOES NOT STOP" PLAQUE.
- (NN) EXISTING "PICK-UP" PAVEMENT MARKINGS TO BE REMOVED.
- (PP) EXISTING ISLAND STRIPING TO BE REMOVED.
- QQ) NEW OGP CROSSWALK MARKINGS.
- (RR) NEW CHANNELIZATION AT OGP DOOR. SEE DETAIL.
- (SS) EXISTING DO NOT ENTER SIGNAGE TO REMAIN.


# NOTES TO CONTRACTOR

- BFR (BUILDING FRONTAGE ROAD)
- OCR (OUTER CIRCULATION ROAD)
- CONTRACTOR SHALL INSTALL 'NEW' STOP BARS, SIGNS, AND TEXT TO MATCH CURRENT DETAILS AT THE LOCATIONS SHOWN ON THESE PLANS.
- ALL SIGNS LOCATED ON THE BUILDING SIDE OF THE BFR SHALL BE INSTALLED ON A SINGLE POST.



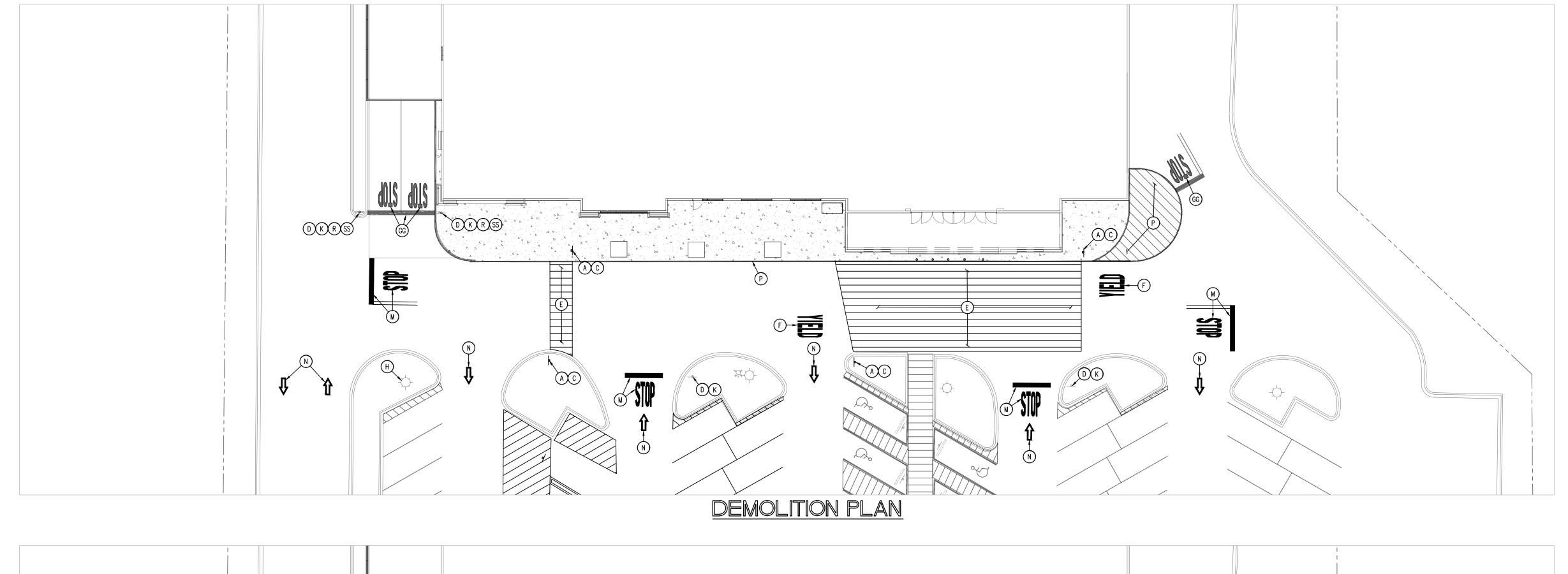
STOP SIGNS AND MARKINGS PLAN

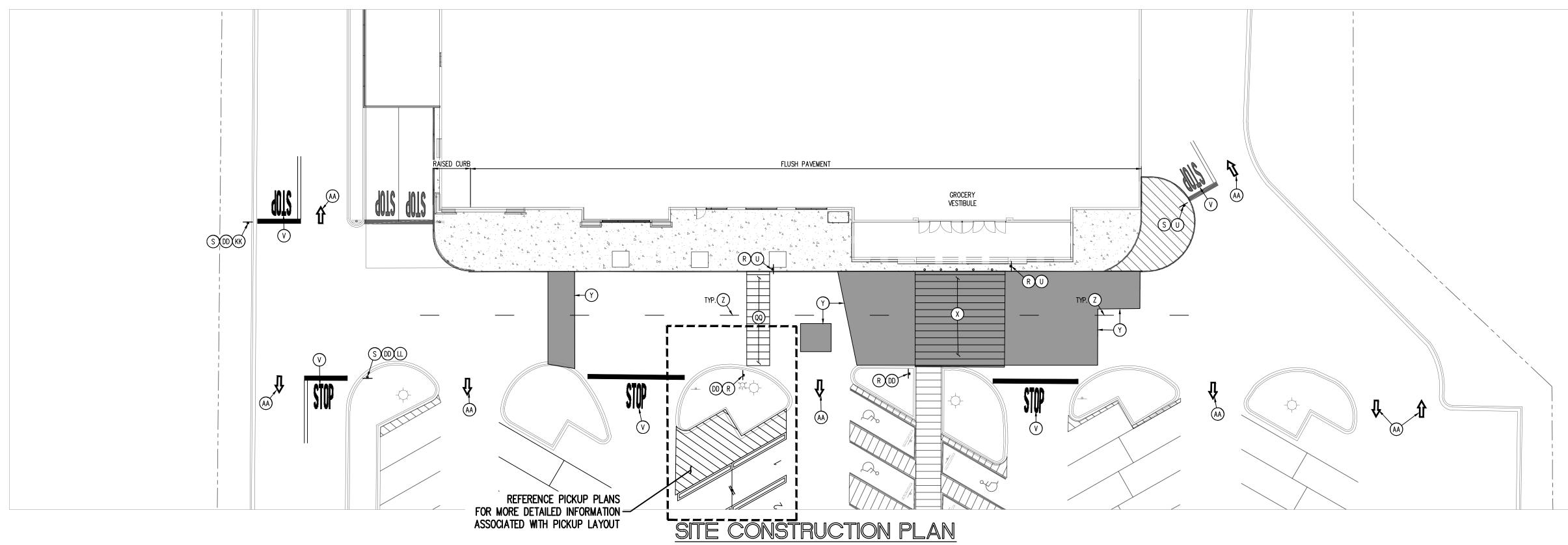












### NOTES TO CONTRACTOR:

- REFERENCE SITE CONSTRUCTION PLAN FOR SITE SPECIFIC DIMENSIONS OF CROSSWALK STRIPING AND LOCATION OF SIGNAGE.
- PROVIDE A COMPREHENSIVE CONSTRUCTION PHASING PLAN FOR THIS WORK TO THE STORE MANAGER 7 DAYS PRIOR TO STARTING ANY WORK. IT IS TO PROVIDE FOR DATES, TIMES AND DURATION OF LANE CLOSURES, TEMPORARY VEHICLE AND PEDESTRIAN TRAFFIC CONTROL.
- ALL EXISTING STRIPING AND PAVEMENT MARKINGS OR TEXT ALONG THE BFR (BUILDING FRONTAGE ROAD) SHALL BE REMOVED. GRIND OUT ANY DIRECTIONAL ARROWS OR STOP BARS/TEXT THAT ARE NOT CORRECTLY LOCATED OR INCONSISTENT WITH THE DETAILS PROVIDED. APPLY SEAL COAT TO THE COMPLETE EXTENT THAT THE STRIPING OR TEXT HAS BEEN REMOVED IN A SINGLE COMPLETE RECTANGLE TO COVER ALL REMOVED STRIPING (DO NOT APPLY SEAL COAT OVER EXISTING STRIPING OR CONCRETE). INSTALL NEW STRIPING AND SIGNAGE AS SHOWN ON THE SITE CONSTRUCTION PLAN.
- ALL SIGNS LOCATED ON THE BUILDING SIDE OF THE BFR SHALL BE INSTALLED ON A SINGLE POST WITH

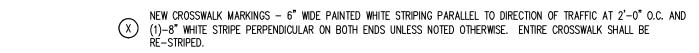
## SITE AND DEMOLITION LEGEND


- (A) EXISTING PEDESTRIAN CROSSING SIGN TO BE REMOVED.
- B) EXISTING STOP SIGN TO BE REMOVED.
- (C) EXISTING SIGN POST, BASE, AND BOLLARD BASE (WHERE APPLICABLE) TO BE REMOVED.
- (D) EXISTING SIGN POST AND BASE TO REMAIN. BOLLARD (WHERE APPLICABLE) TO BE RE-PAINTED.
- (E) EXISTING CROSSWALK STRIPING TO BE REMOVED.
- F EXISTING YIELD PAVEMENT MARKING TO BE REMOVED. G EXISTING CENTERLINE STRIPING TO BE REMOVED
- H EXISTING SITE LIGHT TO REMAIN.
- J EXISTING SOLID DOUBLE YELLOW STRIPING TO BE REMOVED. (K) EXISTING STOP SIGN TO REMAIN.
- (L) EXISTING STOP BAR AND STOP TEXT PAVEMENT MARKINGS TO REMAIN.
- M EXISTING STOP BAR AND STOP TEXT PAVEMENT MARKING TO BE REMOVED.
- (N) EXISTING ARROW PAVEMENT MARKINGS TO BE REMOVED.
- (P) EXISTING FIRE LANE STRIPING TO REMAIN.
- Q EXISTING ARROW PAVEMENT MARKINGS TO REMAIN.
- (R) NEW "STOP HERE FOR PEDESTRIANS" (R1-5B) SIGN.
- S NEW 30"X30" STOP SIGN.
- T NEW 36"X36" STOP SIGN.
- U NEW SIGN MOUNTING AND BASE WITH BOLLARD.
- (V) NEW STOP TEXT AND STOP BAR PAVEMENT MARKINGS.
- W NEW 4" WIDE PAINTED YELLOW STRIPES AT 45' @ 2'-0" O.C.

- LIMITS OF SEAL COAT. APPLY SEAL COAT OVER WHERE STRIPING AND PAVEMENT MARKINGS WERE REMOVED AND WHERE NEW STRIPING AND PAVEMENT MARKINGS WILL BE APPLIED. APPLY NEW STRIPING AND PAVEMENT MARKINGS OVER SEAL
- (Z) NEW 4" WIDE PAINTED YELLOW STRIPES 6' LONG WITH 18' GAPS.
- (AA) NEW OPEN ARROW PAVEMENT MARKINGS.
- (BB) NEW SOLID ARROW PAVEMENT MARKINGS.
- (CC) NEW 4" WIDE DOUBLE SOLID YELLOW STRIPE.
- (DD) NEW SIGN MOUNTING AND BASE WITH BREAK AWAY POST.

(EE) NEW SIGN MOUNTING AND BASE WITH DOUBLE BREAK AWAY POSTS.

- (FF) NEW FIRE LANE STRIPING.
- © EXISTING PAVEMENT MARKINGS/STRIPING TO BE INSPECTED AND REVISED/REFRESHED TO MATCH CURRENT DETAILS/GUIDELINES.
- EXISTING VISIBILITY CONFLICT WITH SIGNAGE. CONTRACTOR SHALL TRIM LANDSCAPING AS REQUIRED TO CREATE UNOBSTRUCTED VIEW OF SIGNAGE.
- (JJ) NEW "ONCOMING TRAFFIC DOES NOT STOP" PLAQUE.
- (KK) NEW "TRAFFIC FROM LEFT DOES NOT STOP" PLAQUE.
- (LL) NEW "TRAFFIC FROM RIGHT DOES NOT STOP" PLAQUE. MM NEW "CROSS TRAFFIC DOES NOT STOP" PLAQUE.
- (NN) EXISTING "PICK-UP" PAVEMENT MARKINGS TO BE REMOVED.
- (PP) EXISTING ISLAND STRIPING TO BE REMOVED.
- QQ NEW OGP CROSSWALK MARKINGS. (RR) NEW CHANNELIZATION AT OGP DOOR. SEE DETAIL.
- (SS) EXISTING DO NOT ENTER SIGNAGE TO REMAIN.






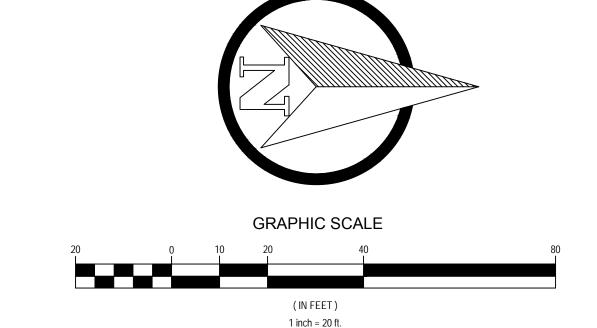


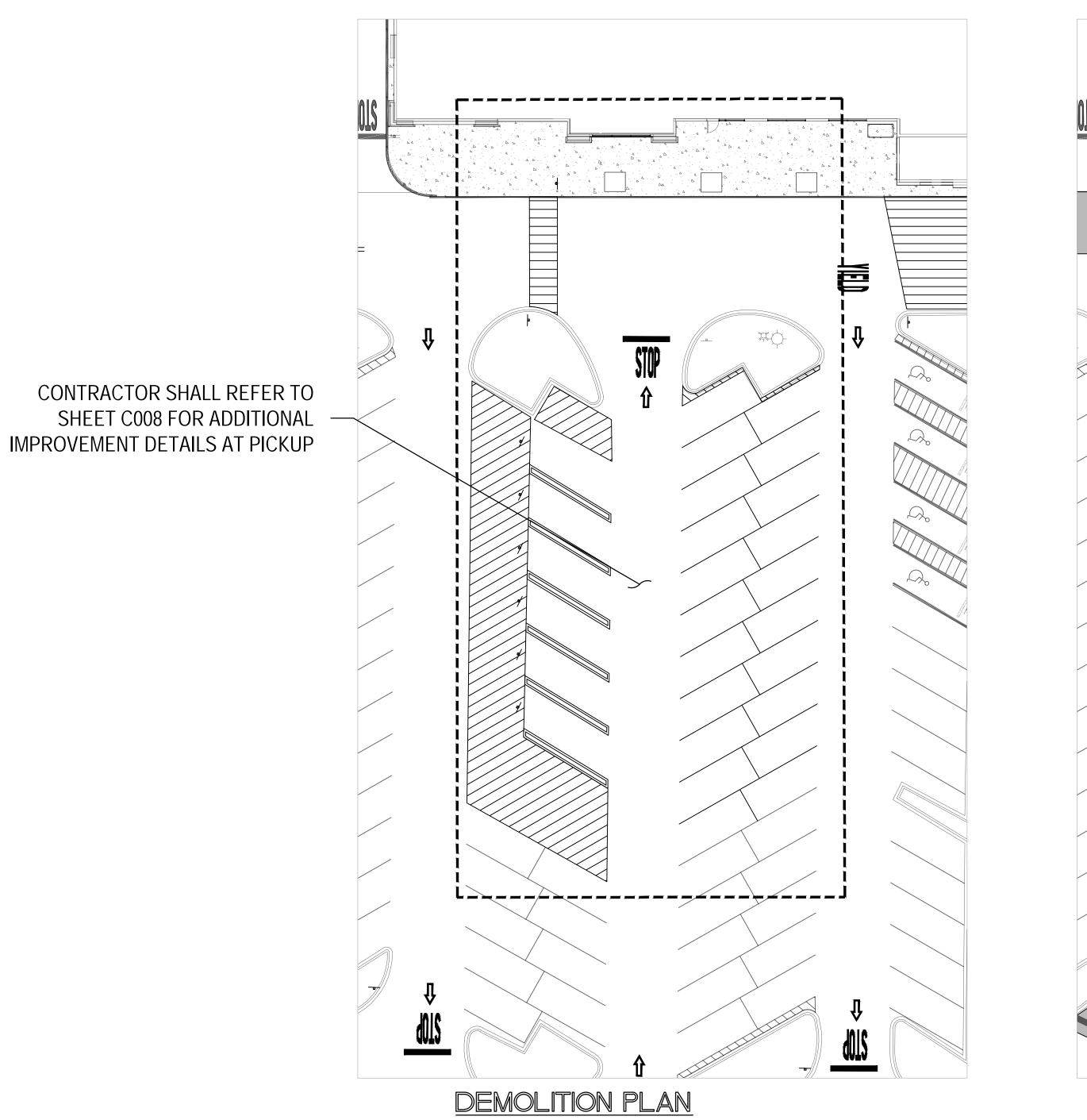


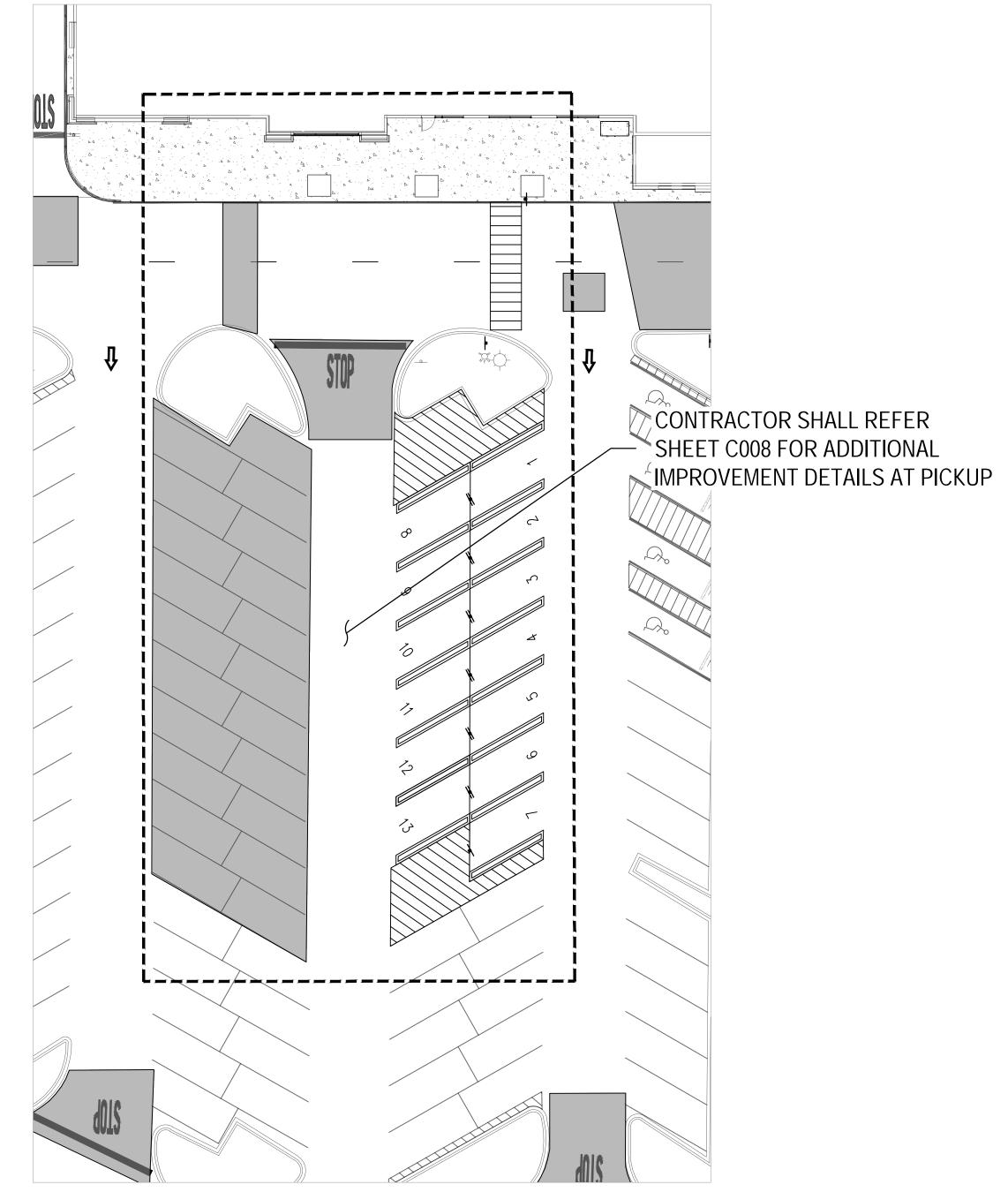




BDA 01/10/22 AS SHOWN ON SHEET JOB No. CYN003317.20





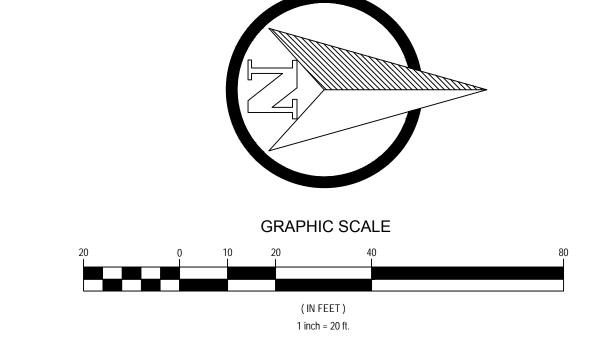


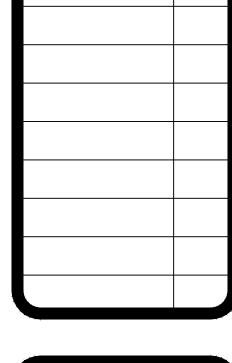
SITE CONSTRUCTION PLAN




SHEET C008 FOR ADDITIONAL

- REFERENCE SITE CONSTRUCTION PLAN FOR SITE SPECIFIC DIMENSIONS OF CROSSWALK STRIPING AND LOCATION OF SIGNAGE.
- PROVIDE A COMPREHENSIVE CONSTRUCTION PHASING PLAN FOR THIS WORK TO THE STORE MANAGER 7 DAYS PRIOR TO STARTING ANY WORK. IT IS TO PROVIDE FOR DATES, TIMES AND DURATION OF LANE CLOSURES, TEMPORARY VEHICLE AND PEDESTRIAN TRAFFIC CONTROL.
- ALL EXISTING STRIPING AND PAVEMENT MARKINGS OR TEXT ALONG THE BFR (BUILDING FRONTAGE ROAD) SHALL BE REMOVED. GRIND OUT ANY DIRECTIONAL ARROWS OR STOP BARS/TEXT THAT ARE NOT CORRECTLY LOCATED OR INCONSISTENT WITH THE DETAILS PROVIDED. APPLY SEAL COAT TO THE COMPLETE EXTENT THAT THE STRIPING OR TEXT HAS BEEN REMOVED IN A SINGLE COMPLETE RECTANGLE TO COVER ALL REMOVED STRIPING (DO NOT APPLY SEAL COAT OVER EXISTING STRIPING OR CONCRETE). INSTALL NEW STRIPING AND SIGNAGE AS SHOWN ON THE SITE CONSTRUCTION PLAN.
- ALL SIGNS LOCATED ON THE BUILDING SIDE OF THE BFR SHALL BE INSTALLED ON A SINGLE POST WITH





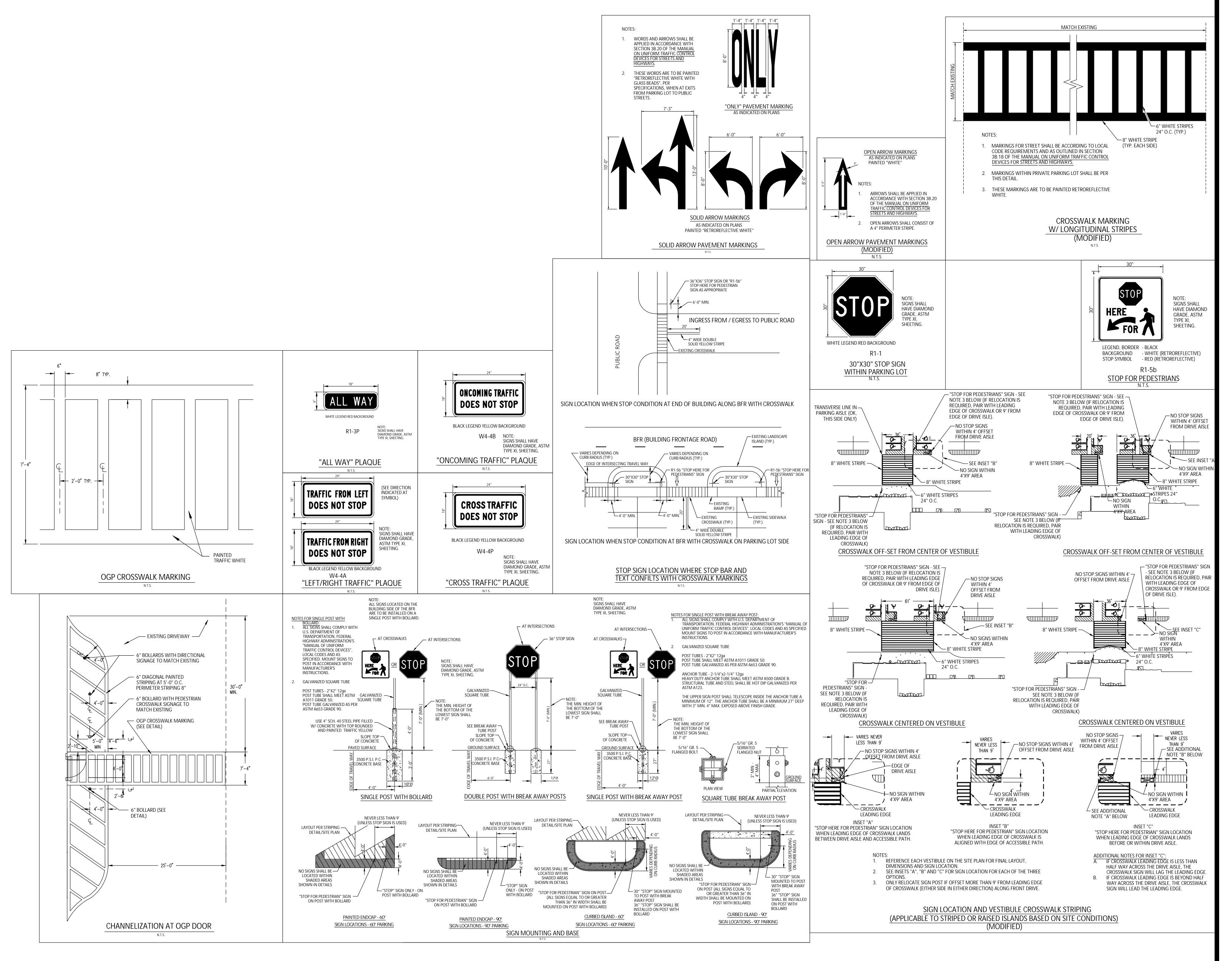















6162 S. Willow Drive, Suite 320 Greenwood Village, CO 80111 303.770.8884 GallowayUS.com




SHBORHOOD MARKET #03317 -221 1 GOLF COURSE RD NW JQUERQUE, BERNALILLO, NEW MEXICO

Walmart >'\

DRAWN
MMC
CHECKED
BDA
DATE
01/10/22
SCALE
AS SHOWN ON SHEET
JOB No.
CYN003317.20
SHEET

C004

SECP AND STOP SIGNS AND MARKINGS DETAIL SHEET



60° PARKING - TWO-WAY DRIVE AISLE

4" WIDE DOUBLE SOLID YELLOW STRIPE (AS SHOWN ON PLANS)

CENTERLINE OF TWO-WAY DRIVE AISLE

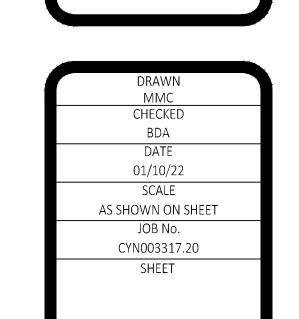
TEXT CENTERED —/ ON DRIVE AISLE

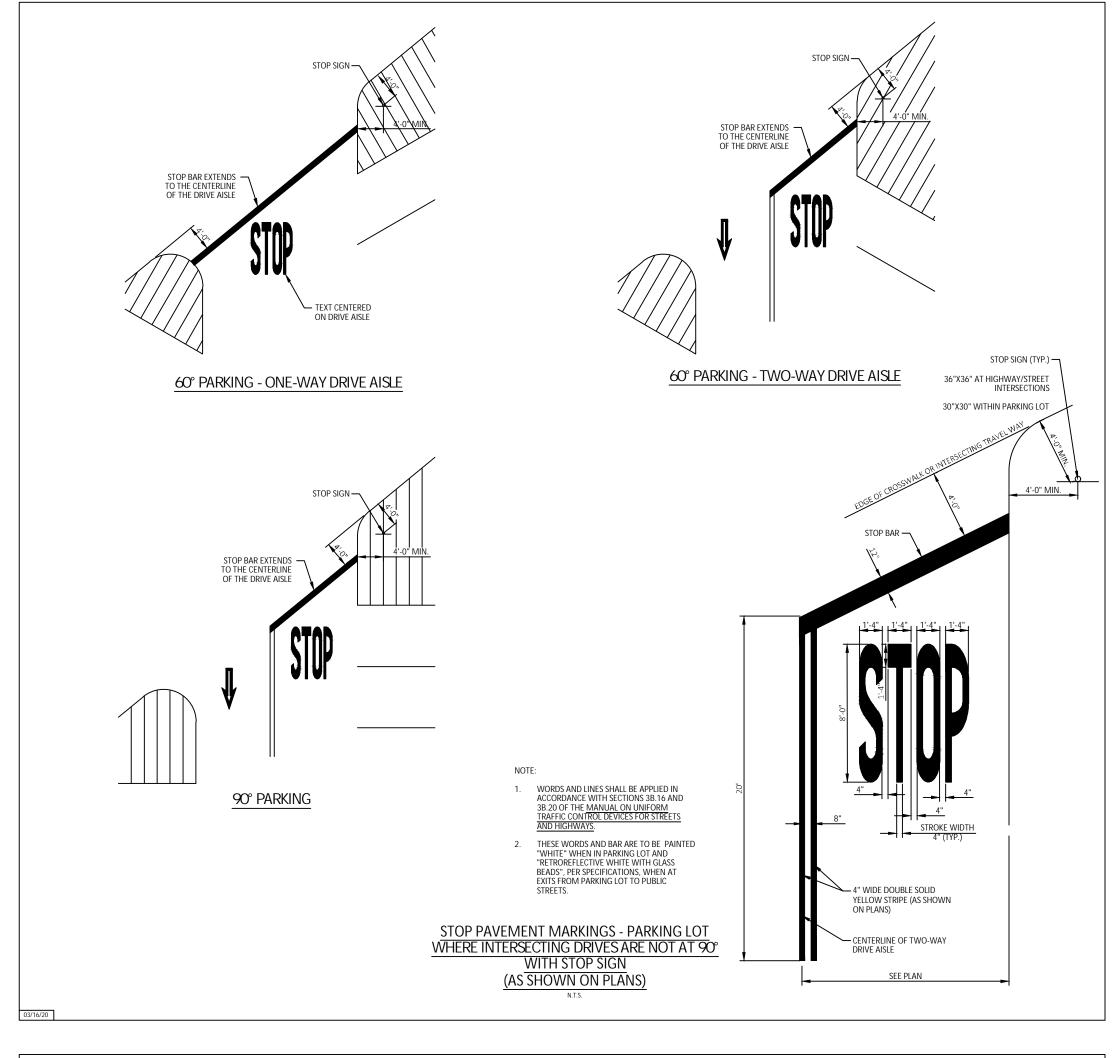
90° PARKING

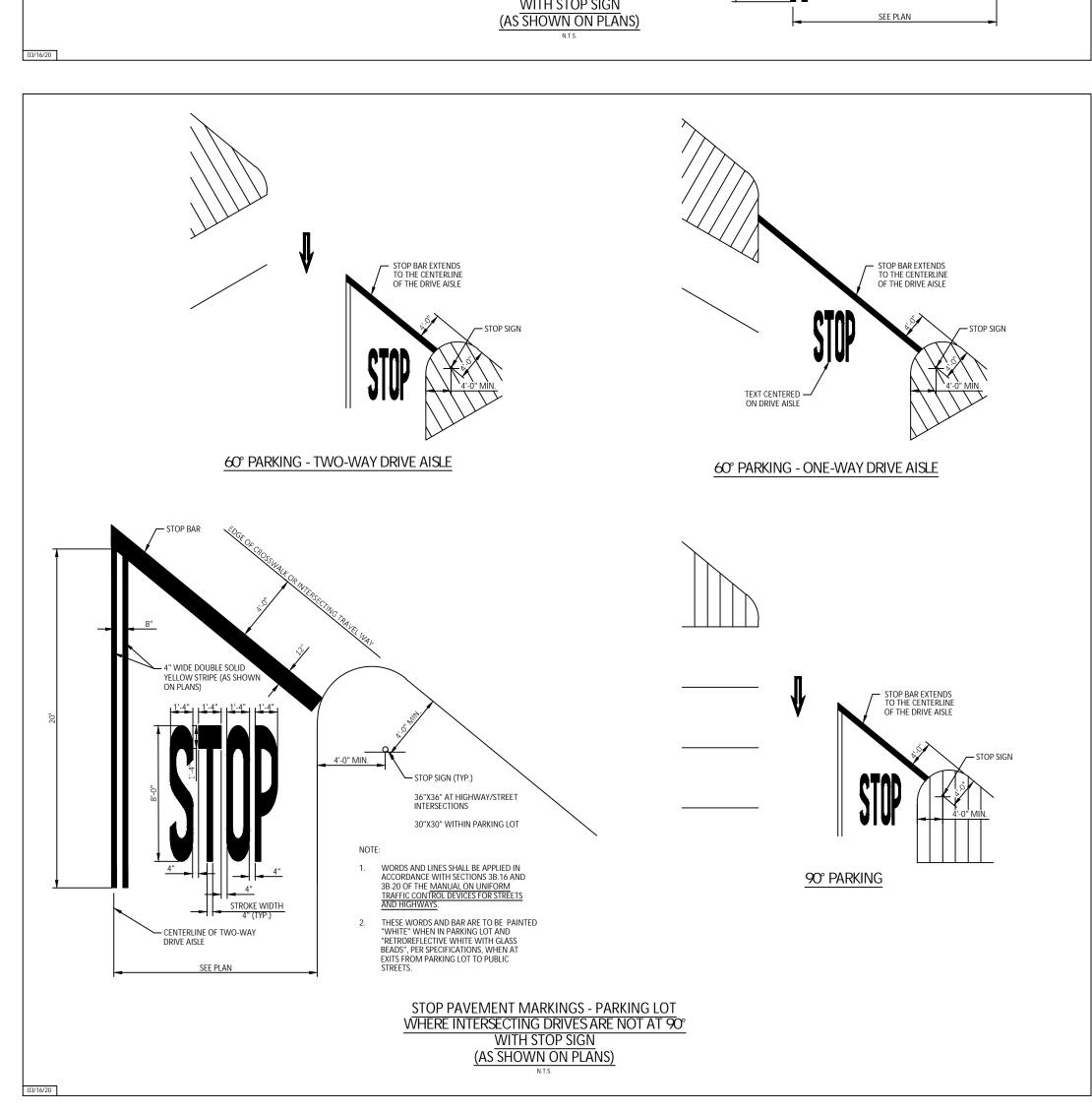


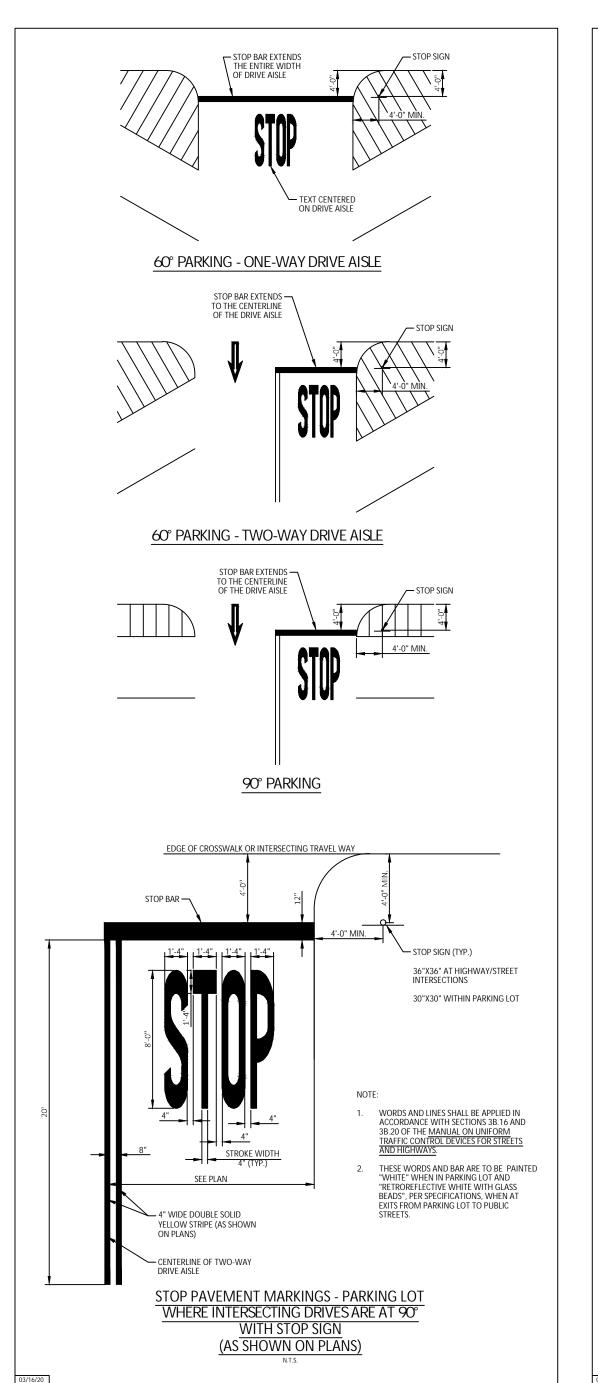


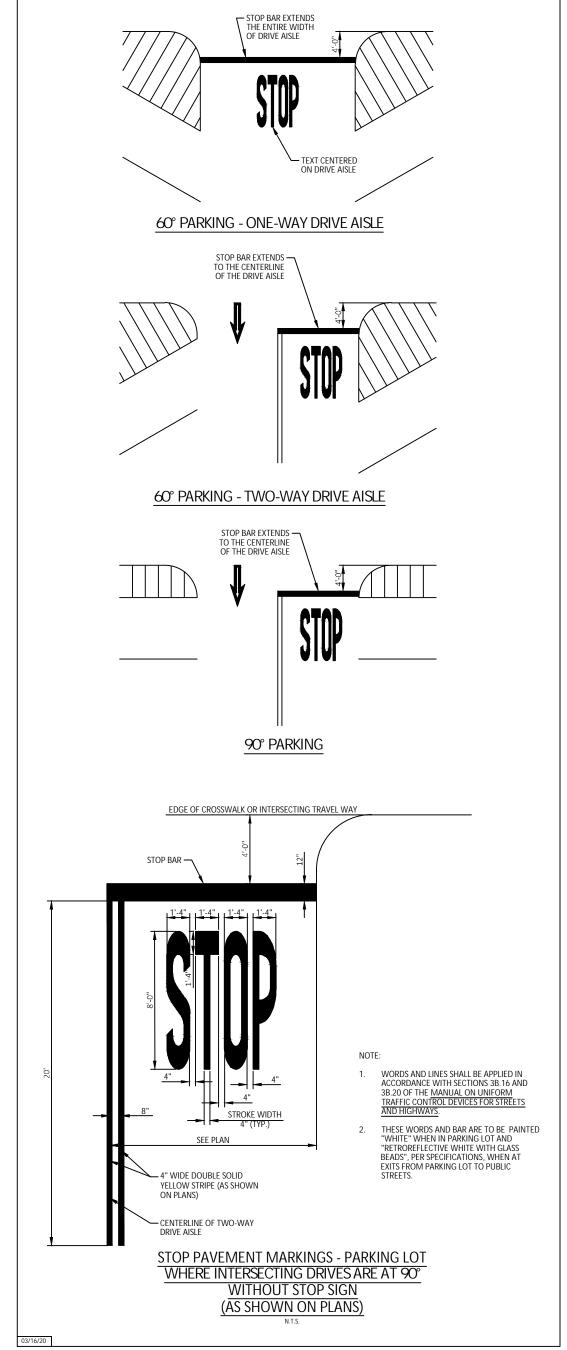


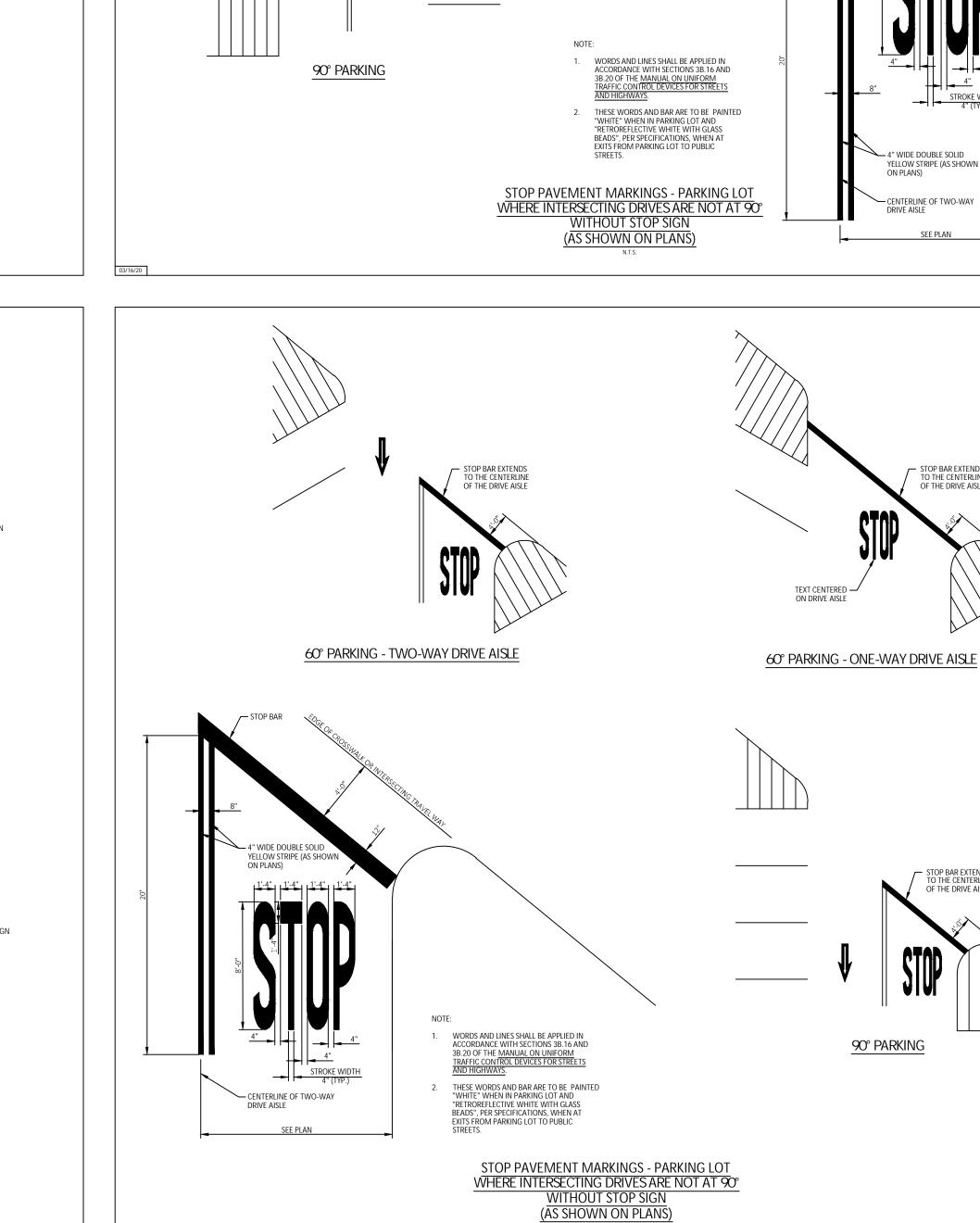




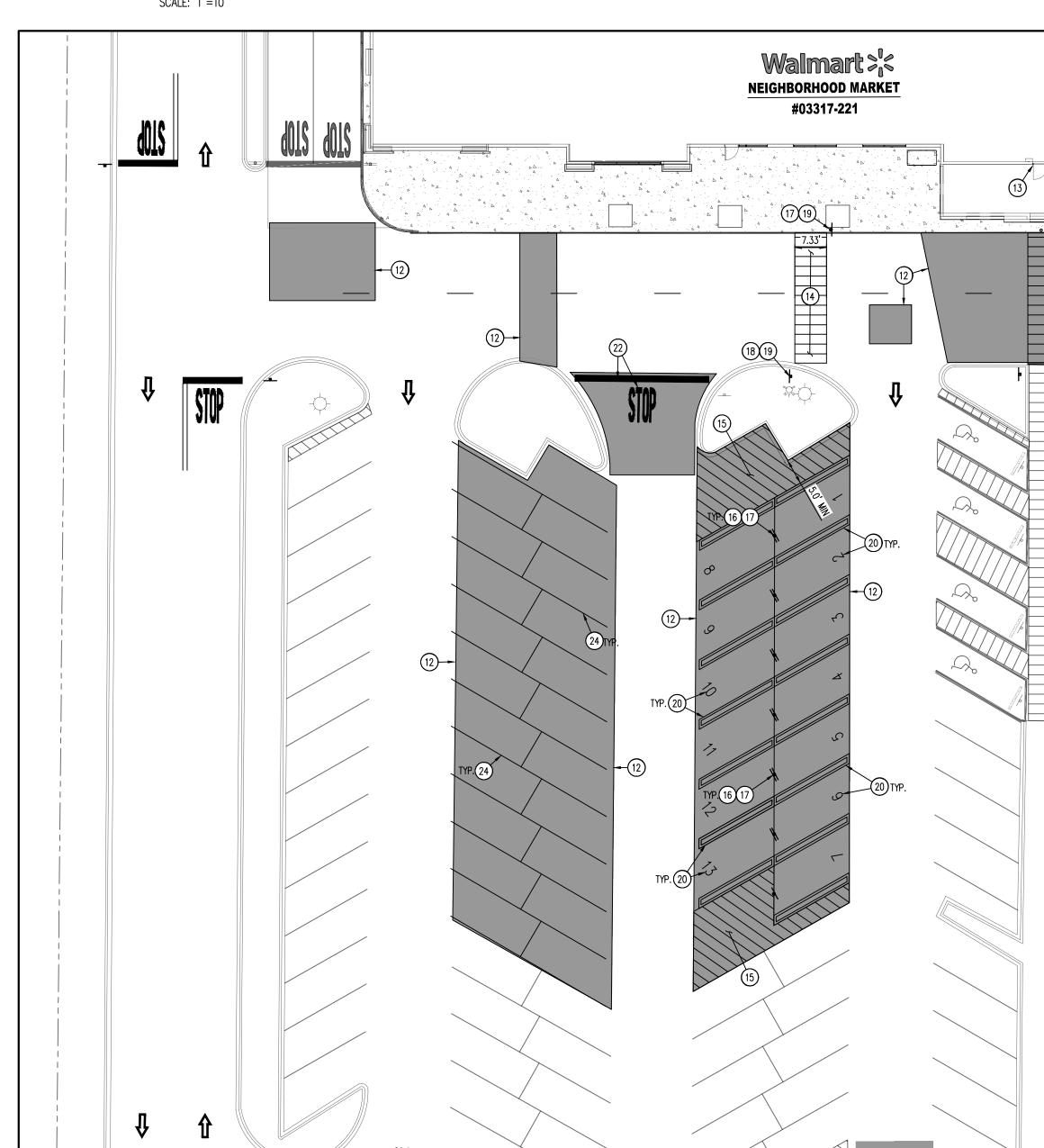








DEMOLITION PLAN - EXISTING PICKUP PARKING



SITE PLAN — PROPOSED PICKUP PARKING SCALE: 1"=10'

- 2. THE CONTRACTOR IS RESPONSIBLE FOR REMOVING ALL DEBRIS FROM THE SITE AND DISPOSING THE DEBRIS IN A LAWFUL MANNER. THE CONTRACTOR IS RESPONSIBLE FOR OBTAINING ALL PERMITS REQUIRED FOR DEMOLITION AND DISPOSAL.
- 3. THE CONTRACTOR SHALL COORDINATE WITH RESPECTIVE UTILITY COMPANIES PRIOR TO THE REMOVAL
- BEST INFORMATION AVAILABLE AND ARE GIVEN FOR THE CONVENIENCE OF THE CONTRACTOR. THE EXISTING UTILITIES.
- 5. ALL EXISTING SEWERS. PIPING AND UTILITIES SHOWN ARE NOT TO BE INTERPRETED AS THE EXACT LOCATION, OR AS THE ONLY OBSTACLES THAT MAY OCCUR ON THE SITE. VERIFY EXISTING CONDITIONS AND PROCEED WITH CAUTION AROUND ANY ANTICIPATED FEATURES. GIVE NOTICE TO ALL UTILITY COMPANIES REGARDING DESTRUCTION AND REMOVAL OF ALL SERVICE LINES AND CAP ALL LINES BEFORE PROCEEDING WITH THE WORK. UTILITIES DETERMINED TO BE ABANDONED AND LEFT IN PLACE SHALL BE GROUTED IF UNDER BUILDING.
- 6. CONTRACTOR MUST PROTECT THE PUBLIC AT ALL TIMES WITH FENCING, BARRICADES, ENCLOSURES, ETC., BE NEW. DAMAGE TO ALL EXISTING CONDITIONS TO REMAIN WILL BE REPLACED AT CONTRACTOR'S
- REQUIRED AS SHOWN ON THESE CONSTRUCTION PLANS, BUT IF ANY DAMAGE IS INCURRED ON ANY OF THE SURROUNDING PAVEMENT, ETC. THE CONTRACTOR SHALL BE RESPONSIBLE FOR IT'S REMOVAL AND
- 9. ALL EXISTING UTILITIES SHOWN ARE LOCATED ACCORDING TO THE INFORMATION AVAILABLE TO THE ENGINEER AT THE TIME THE DRAWINGS WERE PREPARED AND HAVE NOT BEEN INDEPENDENTLY VERIFIED ARE SHOWN OR THAT THE LOCATION OF THOSE SHOWN ARE ACCURATE. FINDING THE ACTUAL LOCATION OF ANY EXISTING UTILITIES IS THE CONTRACTOR'S RESPONSIBILITY AND SHALL BE DONE BEFORE HE AND ALL UNDERGROUND UTILITIES. THE OWNER OR ENGINEER WILL ASSUME NO LIABILITY FOR ANY DAMAGES SUSTAINED OR COST INCURRED BECAUSE OF THE OPERATIONS IN THE VICINITY OF EXISTING UTILITIES OR STRUCTURES, NOR FOR TEMPORARY BRACING AND SHORING OF SAME. IF IT IS NECESSARY TO SHORE, BRACE, SWING OR RELOCATE A UTILITY, THE UTILITY COMPANY OR DEPARTMENT AFFECTED SHALL BE CONTACTED BY THE CONTRACTOR AND THEIR PERMISSION OBTAINED REGARDING THE METHOD
- 10. THE CONTRACTOR SHALL HAVE AVAILABLE AT THE JOB SITE AT ALL TIMES ONE COPY OF THE CONTRACT DOCUMENTS INCLUDING PLANS, SPECIFICATIONS, COPIES OF ANY REQUIRED CONSTRUCTION PERMITS, AND
- 12. CONTRACTOR SHALL COMPLY TO THE FULLEST EXTENT WITH THE LATEST OSHA STANDARDS FOR EXCAVATION AND TRENCHING PROCEDURES. CONTRACTOR SHALL USE SUPPORT SYSTEMS, SLOPING, BENCHING, ETC. AS NECESSARY FOR THESE OPERATIONS, AND SHALL COMPLY WITH ALL OSHA PERFORMANCE CRITERIA.
- 13. DO NOT INTERRUPT EXISTING UTILITIES SERVICING FACILITIES OCCUPIED AND USED BY THE OWNER OR OTHERS DURING OCCUPIED HOURS EXCEPT WHEN SUCH INTERRUPTIONS HAVE BEEN AUTHORIZED IN WRITING BY THE OWNER AND THE LOCAL MUNICIPALITIES. INTERRUPTIONS SHALL ONLY OCCUR AFTER
- 14. ANY RECYCLED MATERIAL TO BE STOCKPILED ON THE SITE SHALL BE STORED IN AS SMALL AN AREA AS PRACTICAL AND THE LOCATION OF ANY STOCKPILE SHALL BE WELL CLEAR OF THE BUILDING PAD AREA
- BID PURPOSES. CONTRACTOR SHALL VERIFY QUANTITIES NECESSARY TO DEMO FACILITIES SHOWN.
- MATERIAL CONTRACTOR. REFERENCE ARCHITECTURAL PLANS FOR LIMITS OF BUILDING DEMOLITION.

### SITE NOTES

- NECESSARY. ALL COST SHALL BE INCLUDED IN BASE BID.
- 6. THE SITE WORK FOR THIS PROJECT SHALL MEET OR EXCEED "THE SITE SPECIFIC SPECIFICATIONS".

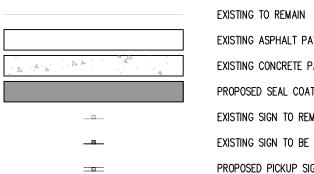
### PARKING TABLE ANALYSIS PARKING COUNT BASED ON AVAILABLE AERIAL IMAGERY. FIELD VERIFICATION REQUIRED. PROPOSED SOLUTION EXISTING BUILDING SQUARE FOOTAGE 39,690 SQ FT 39,690 SQ FT 1 STALL/ 225 SQ FT 1 STALL/ 225 SQ FT PARKING REQUIREMENTS REQUIRED STALLS STANDARD STALLS 144 146 ADA STALLS PICKUP STALLS TOTAL PARKING STALLS PARKING RATIO 4.03 SPACES / 1,000 SF 4.21 SPACES / 1,000 SF



- 1. THE CONTRACTOR IS RESPONSIBLE FOR THE DEMOLITION, REMOVAL, AND DISPOSAL (IN A LOCATION APPROVED BY ALL GOVERNING AUTHORITIES) ALL STRUCTURES, PADS, WALLS, FLUMES, FOUNDATIONS, PARKING, DRIVES, DRAINAGE STRUCTURES, UTILITIES, ETC., SUCH THAT THE IMPROVEMENTS SHOWN ON THE PROPOSED PLANS CAN BE CONSTRUCTED. ALL FACILITIES TO BE REMOVED SHALL BE UNDERCUT TO SUITABLE MATERIAL AND BROUGHT TO GRADE WITH SUITABLE COMPACTED FILL MATERIAL PER THE SPECIFICATIONS. PRIOR TO DEMOLITION OCCURRING, ALL EROSION CONTROL DEVICES ARE TO BE INSTALLED.
- AND/OR RELOCATION OF UTILITIES. THE CONTRACTOR SHALL COORDINATE WITH THE UTILITY COMPANY CONCERNING PORTIONS OF WORK WHICH MAY BE PERFORMED BY THE UTILITY COMPANY THEMSELVES AND ANY FEES WHICH ARE TO BE PAID TO THE UTILITY COMPANY FOR THEIR SERVICES. THE CONTRACTOR IS RESPONSIBLE FOR PAYING ALL FEES AND CHARGES.
- 4. THE LOCATIONS OF ALL EXISTING UTILITIES SHOWN ON THIS PLAN HAVE BEEN DETERMINED FROM THE ENGINEER ASSUMES NO RESPONSIBILITY FOR THEIR ACCURACY. PRIOR TO THE START OF ANY DEMOLITION ACTIVITY, THE CONTRACTOR SHALL NOTIFY THE UTILITY COMPANIES FOR MARKING ONSITE LOCATIONS OF
- (AND OTHER APPROPRIATE BEST MANAGEMENT PRACTICES) AS APPROVED BY CITY AND OWNER. SHOULD REMOVAL AND/OR RELOCATION ACTIVITIES DAMAGE EXISTING FACILITIES TO REMAIN, THE CONTRACTOR SHALL PROVIDE NEW MATERIALS/ STRUCTURES IN ACCORDANCE WITH THE CONTRACT DOCUMENTS. EXCEPT FOR MATERIALS DESIGNED TO BE RELOCATED ON THIS PLAN, ALL OTHER CONSTRUCTION MATERIALS SHALL
- 7. CONTRACTOR SHALL LIMIT SAW-CUT & PAVEMENT REMOVAL TO ONLY THOSE AREAS WHERE IT IS
- 8. IT IS THE CONTRACTORS RESPONSIBILITY TO CONTACT THE VARIOUS UTILITY COMPANIES WHICH MAY HAVE BURIED OR AERIAL UTILITIES WITHIN OR NEAR THE CONSTRUCTION AREA BEFORE COMMENCING WORK. THE CONTRACTOR SHALL PROVIDE 72 HOURS MINIMUM NOTICE TO ALL UTILITY COMPANIES PRIOR TO BEGINNING
- BY THE OWNER OR THE ENGINEER. GUARANTEE IS NOT MADE THAT ALL EXISTING UNDERGROUND UTILITIES COMMENCES ANY WORK IN THE VICINITY. FURTHERMORE, THE CONTRACTOR SHALL BE SOLELY RESPONSIBLE FOR ANY AND ALL DAMAGE DUE TO THE CONTRACTORS FAILURE TO EXACTLY LOCATE AND PRESERVE ANY
- TO USE FOR SUCH WORK.
- EROSION CONTROL PLANS AND INSPECTION REPORTS (SWPPP). 11. ANY DISCREPANCIES ON THE DRAWINGS SHALL BE IMMEDIATELY BROUGHT TO THE ATTENTION OF THE OWNER/ENGINEER BEFORE COMMENCING WORK. NO FIELD CHANGES OR DEVIATIONS FROM DESIGN ARE TO BE MADE WITHOUT PRIOR APPROVAL OF THE OWNER AND NOTIFICATION TO THE ENGINEER. NO CONSIDERATION WILL BE GIVEN TO CHANGE ORDERS FOR WHICH THE OWNER AND ENGINEER WERE NOT
- CONTACTED PRIOR TO CONSTRUCTION OF THE AFFECTED ITEM.
- ACCEPTABLE TEMPORARY SERVICE HAS BEEN PROVIDED.
- AND THE LOCATION MUST BE PRE-APPROVED BY THE ENGINEER AND OWNER PRIOR TO STOCKPILING. 15. QUANTITIES SHOWN HERE ARE APPROXIMATE AND ARE PROVIDED FOR CONVENIENCE ONLY AND NOT FOR
- 16. ASBESTOS OR HAZARDOUS MATERIAL, IF FOUND ON SITE, SHALL BE REMOVED BY A LICENSED HAZARDOUS
- 1. ALL WORK AND MATERIALS SHALL COMPLY WITH ALL CITY/COUNTY REGULATIONS AND CODES AND O.S.H.A. 2. CONTRACTOR SHALL REFER TO THE ARCHITECTURAL PLANS FOR EXACT LOCATIONS AND DIMENSIONS OF
- VESTIBULES, SLOPE PAVING, SIDEWALKS, EXIT PORCHES, TRUCK DOCKS, PRECISE BUILDING DIMENSIONS AND EXACT BUILDING UTILITY ENTRANCE LOCATIONS. 3. ALL DIMENSIONS ARE TO THE FACE OF CURB UNLESS OTHERWISE NOTED. 4. EXISTING STRUCTURES WITHIN CONSTRUCTION LIMITS ARE TO BE ABANDONED, REMOVED OR RELOCATED AS
- 5. CONTRACTOR SHALL BE RESPONSIBLE FOR ALL RELOCATIONS, (UNLESS OTHERWISE NOTED ON PLANS) INCLUDING BUT NOT LIMITED TO, ALL UTILITIES, STORM DRAINAGE, SIGNS, TRAFFIC SIGNALS & POLES, ETC. AS REQUIRED. ALL WORK SHALL BE IN ACCORDANCE WITH GOVERNING AUTHORITIES REQUIREMENTS AND PROJECT SITE WORK SPECIFICATIONS AND SHALL BE APPROVED BY SUCH. ALL COST SHALL BE INCLUDED IN



LEGEND



EXISTING CONCRETE PAVEMENT TO REMAIN PROPOSED SEAL COAT OF EXISTING PAVEMENT EXISTING SIGN TO REMAIN EXISTING SIGN TO BE REMOVED PROPOSED PICKUP SIGNAGE

Vallmart

AI 85

2021 MAJOR PROJECT

ISSUE BLOCK

CHECKED BY:

PROTO CYCLE:

DOCUMENT DATE: 01/10/202


EXISTING ASPHALT PAVEMENT TO REMAIN

- SITE & DEMOLITION SCHEDULE
- (1) EXISTING WALMART BUILDING TO REMAIN.
- 2 EXISTING CONCRETE PAVEMENT/SIDEWALK TO REMAIN.
- (3) EXISTING ASPHALT PAVEMENT TO REMAIN.
- (4) EXISTING PARKING LOT STRIPING & PAVEMENT MARKING TO REMAIN.
- (5) EXISTING PARKING LOT STRIPING AND/OR PAVEMENT MARKING TO BE REMOVED.
- (6) EXISTING CURB AND GUTTER TO REMAIN.
- (7) EXISTING LIGHT POLE AND BASE TO REMAIN.
- (8) EXISTING ARROW PAVEMENT MARKING TO BE REMOVED.
- (9) EXISTING SIGN POST, BASE, AND BOLLARD BASE (WHERE APPLICABLE) TO BE REMOVED.
- (10) EXISTING PAVEMENT MARKING TO REMAIN.
- (11) PROPOSED 30"X30" STOP SIGN (REF SITE DETAILS).
- (12) PROPOSED SEAL COAT OF EXISTING PAVEMENT.
- (13) VESTIBULE UTILIZED BY ASSOCIATES FOR PICKUP OPERATIONS.
- (14) PROPOSED PICKUP CROSSWALK STRIPING (REF. SITE DETAILS).
- (15) PROPOSED 4" SOLID YELLOW PAINTED STRIPES AT 45° @ 2'-0" O.C.
- (16) PROPOSED PICKUP SIGNAGE (REF. SITE DETAILS). (17) PROPOSED SIGN MOUNTING AND BASE WITH BOLLARD (REF. SITE DETAILS).
- (18) PROPOSED SIGN MOUNTING & BASE WITH BREAKAWAY POST (REF. SITE DETAILS).
- (19) PROPOSED R1-5B "STOP HERE FOR PEDESTRIANS" SIGNAGE (REF. SITE DETAILS). (20) PROPOSED PICKUP STALL STRIPING AND PICKUP NUMBER MARKING (REF. SITE DETAILS).
- (21) PROPOSED OPEN ARROW PAVEMENT MARKINGS (REF. SITE DETAILS).
- (22) PROPOSED STOP BAR AND STOP TEXT (REF. SITE DETAILS).
- (23) EXISTING FIRE HYDRANT TO REMAIN.
- PROPOSED PARKING LOT STRIPING (4" WIDE TRAFFIC YELLOW MATCHING EXISTING PARKING STALL DIMENSIONS).
- EXISTING SIGN POST TO REMAIN, BASE, AND BOLLARD BASE (WHERE APPLICABLE) TO REMAIN.

CAUTION - NOTICE TO CONTRACTOR

1. ALL UTILITY LOCATIONS SHOWN ARE BASED ON MAPS PROVIDED BY THE APPROPRIATE UTILITY COMPANY AND FIELD SURFACE EVIDENCE AT THE TIME OF SURVEY AND IS TO BE CONSIDERED AN APPROXIMATE LOCATION ONLY. IT IS THE CONTRACTOR'S RESPONSIBILITY TO FIELD VERIFY THE FIELD LOCATION OF ALL UTILITIES, PUBLIC OR PRIVATE, WHETHER SHOWN ON THE PLANS OR NOT, PRIOR TO CONSTRUCTION. REPORT ANY DISCREPANCIES TO THE ENGINEER PRIOR TO CONSTRUCTION.

2. WHERE A PROPOSED UTILITY CROSSES AN EXISTING UTILITY, IT IS THE CONTRACTOR'S RESPONSIBILITY TO FIELD VERIFY THE HORIZONTAL AND VERTICAL LOCATION OF SUCH EXISTING UTILITY, EITHER THROUGH POTHOLING OR ALTERNATIVE METHOD. REPORT INFORMATION TO THE ENGINEER PRIOR TO CONSTRUCTION.

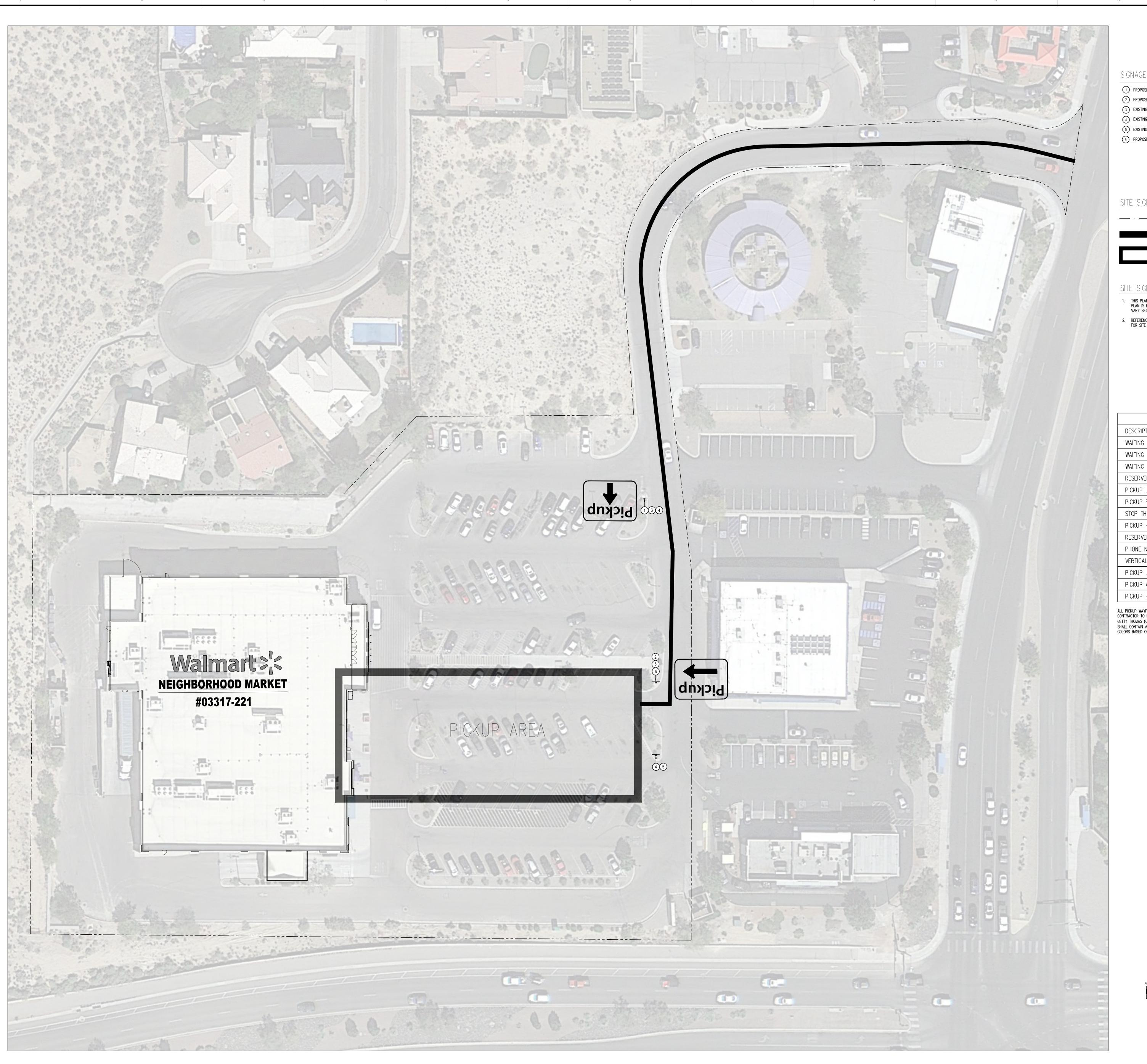


1 inch = 10 ft.

DEMOLITION

AND SITE

PLAN





- 1) PROPOSED PICKUP SIGNAGE, AHEAD. SEE DETAIL SHEET C3 FOR SIGNAGE AND LOCATION DETAILS.
- 2) PROPOSED PICKUP SIGNAGE, RIGHT. SEE DETAIL SHEET C3 FOR SIGNAGE AND LOCATION DETAILS.
- (3) EXISTING PICKUP SIGNAGE AND SIGN POST TO REMAIN.
- (4) EXISTING PICKUP SIGNAGE TO BE REMOVED.
- 5) EXISTING SIGN POST, BASE, AND BOLLARD BASE (WHERE APPLICABLE) TO BE REMOVED.
- (6) PROPOSED PICKUP SIGN POST WITH BREAKAWAY BASE.

### SITE SIGNAGE LEGEND


PROPOSED PATH OF TRAVEL FOR PICKUP CUSTOMER.

SITE SIGNAGE NOTES

- THIS PLAN WAS PREPARED BASED ON AN AERIAL CAPTURED 10/26/2018. THIS
  PLAN IS FOR ILLUSTRATIVE PURPOSES ONLY. ACTUAL FIELD CONDITIONS MAY
  VARY SIGNIFICANTLY FROM THIS DRAWING.
- REFERENCE SITE DETAILS FOR SIGN LOCATION & VESTIBULE CROSSWALK DETAILS FOR SITE SIGNAGE OFFSETS.

PICKUP EXTERIOR SIGN SC	 CHEDULE	
DESCRIPTION	DIMENSIONS	QUANTITY
WAITING SPACES LEFT	18 X 24	_
WAITING SPACES RIGHT	18 X 24	_
WAITING SPACES AHEAD	18 X 24	_
RESERVED WAITING	18 X 24	_
PICKUP LEFT PHARMACY RIGHT	18 X 24	_
PICKUP RIGHT PHARMACY LEFT	18 X 24	_
STOP THANKS FOR ORDERING	18 X 36	_
PICKUP HOURS	18 X 36	_
RESERVED	18 X 18	13
PHONE NUMBER	8 X 18	13
VERTICAL PICKUP	18 X 36	13
PICKUP LEFT	18 X 24	_
PICKUP AHEAD	18 X 24	1
PICKUP RIGHT	18 X 24	1

ALL PICKUP WAYFINDING AND STALL SIGNS ARE WALMART SUPPLIED AND CONTRACTOR INSTALLED. CONTRACTOR TO PLACE SIGN ORDER AT LEAST 3 WEEKS IN ADVANCE. ORDER SHALL BE SENT VIA EMAIL TO GETTY THOMAS (Getty.Thomas@walmart.com) AND BRAD KEENER (Bradley.Keener@walmart.com). REQUEST SHALL CONTAIN A DELIVERY ADDRESS, DESIRED DELIVERY DATE, AND ANY SITE SPECIFIC SIGN SIZE AND/OR COLORS BASED ON APPROVED PLANS.




( IN FEET ) 1 inch = 30 ft.

SITE SIGNAGE

PLAN

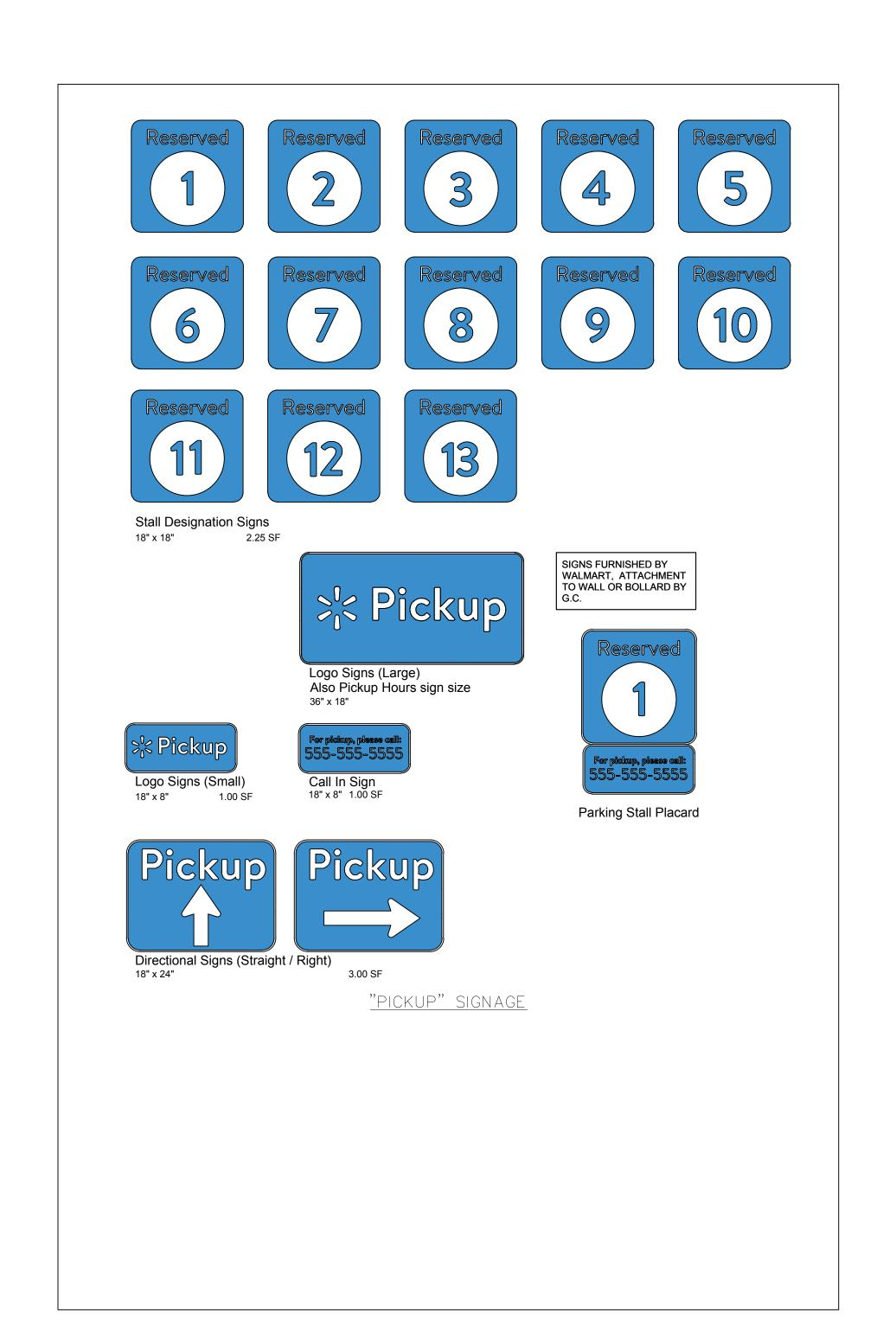


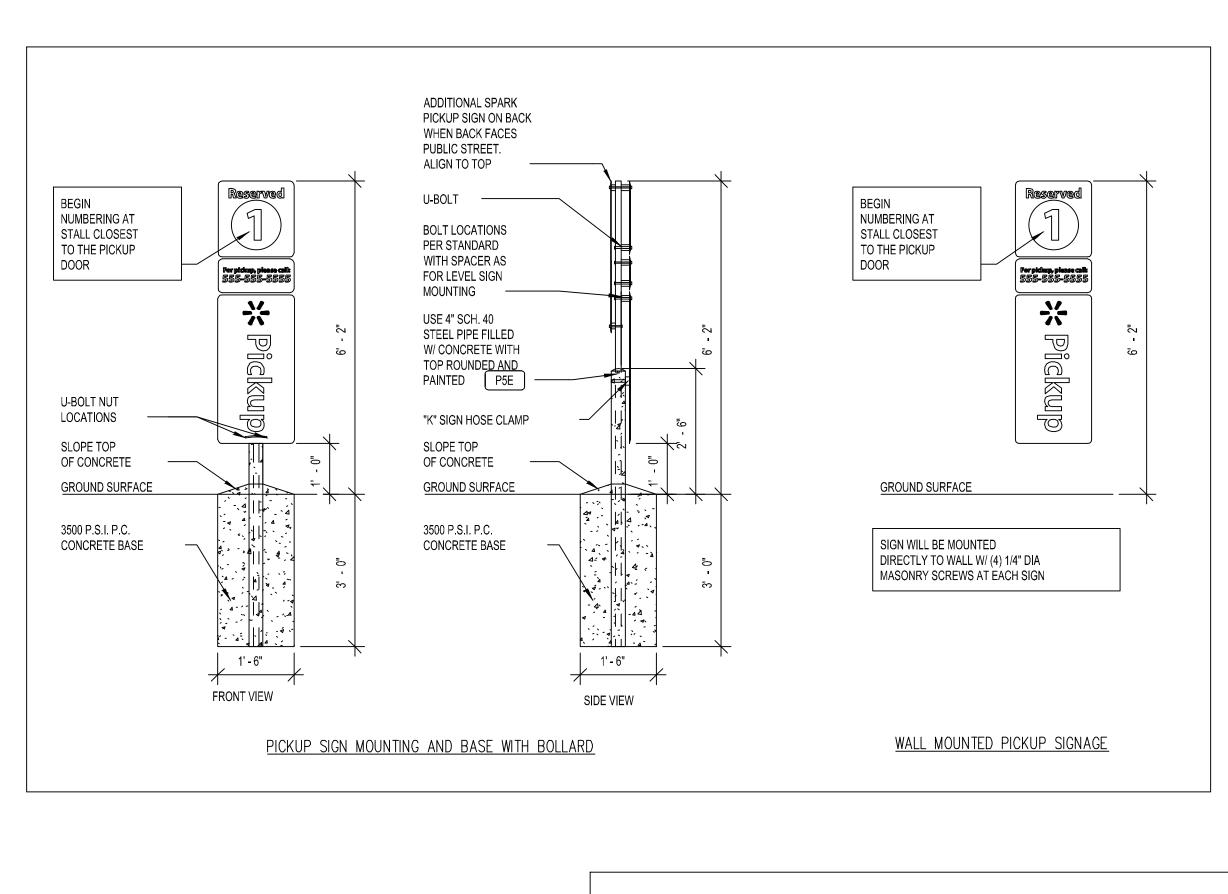


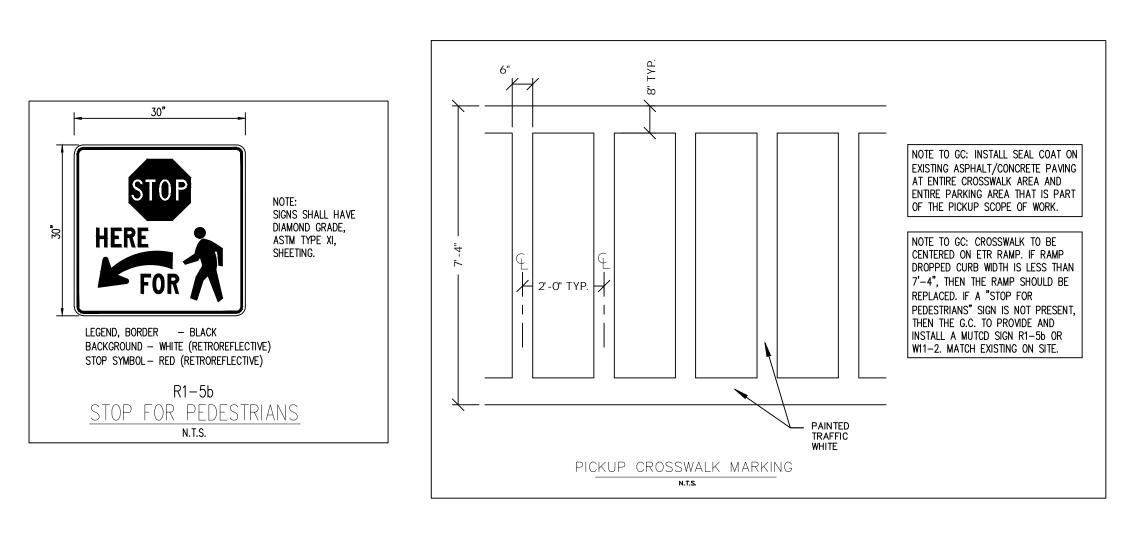


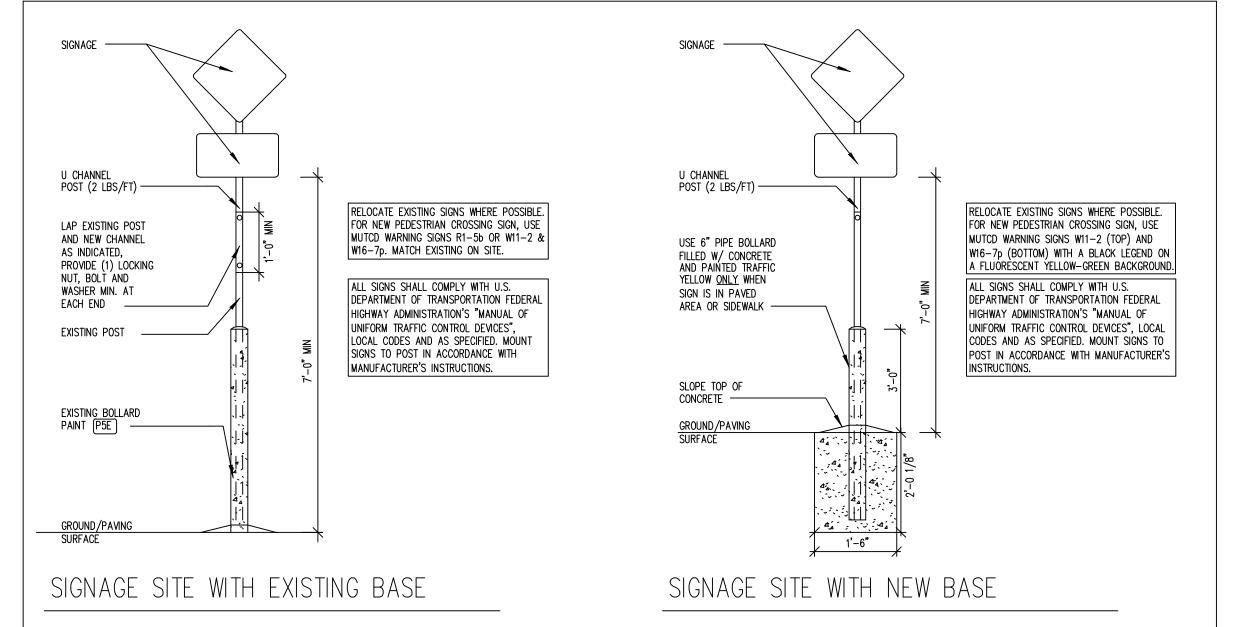
2021 MAJOR PROJECT

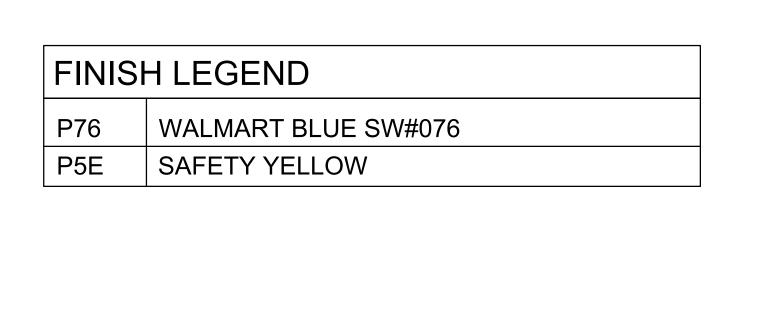
DOCUMENT DATE: 01/10/2022

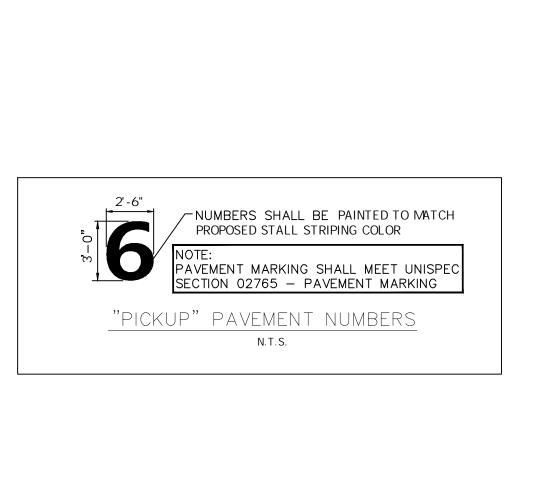


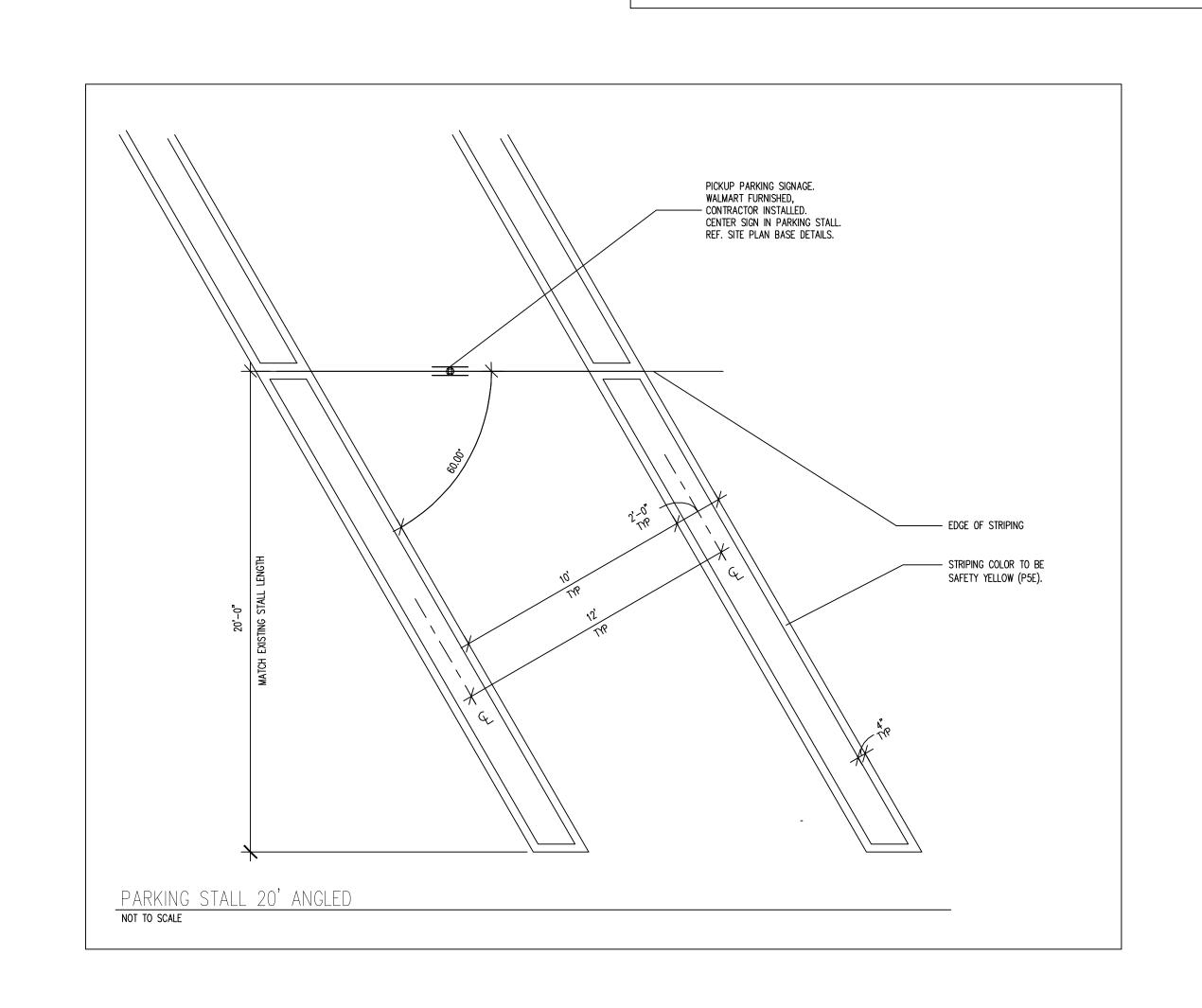

















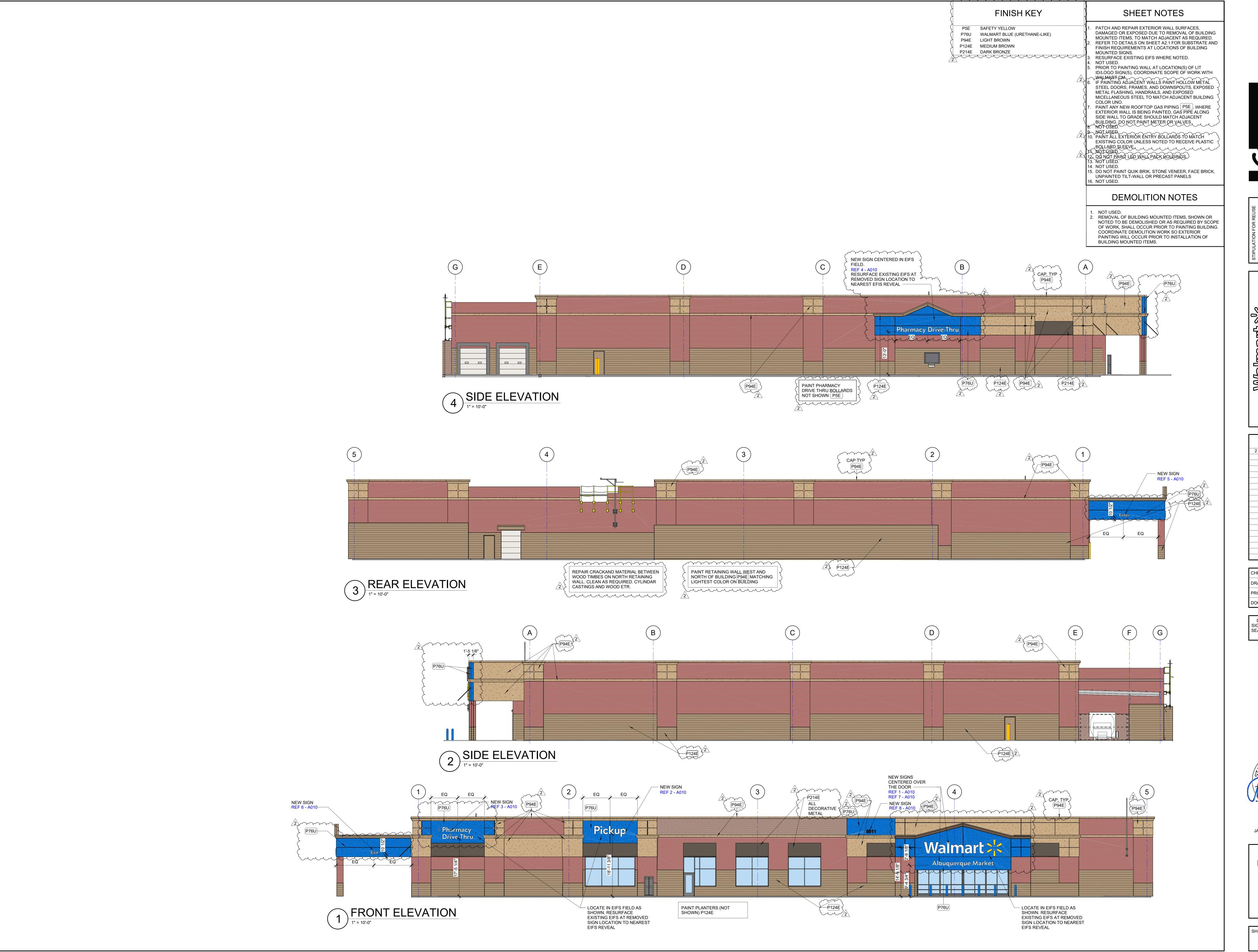


Walmare Solver on will colf course on will 2021 MAJOR PROJECT ISSUE BLOCK

CHECK	ED BY:	BDA
DRAWN	BY:	ММС
PROTO	CYCLE:	

DOCUMENT DATE: 01/10/202

SITE DETAILS





STIPULATION FOR REUSE

THIS DRAWING WAS PREPARED FOR USE
ON A SPECIFIC SITE AT ALBUQUERQUE
(GOLF), NM CONTEMPORANEOUSLY WITH
ITS ISSUE DATE ON 011/02022 AND ITS
NOT SUITABLE FOR USE ON A DIFFERENT
PROJECT SITE OR AT A LATER TIME. USE
OF THIS DRAWING FOR REFERENCE OR
EXAMPLE ON ANOTHER PROJECT
REQUIRES THE SERVICES OF PROPERLY
LICENSED ARCHITECTS AND ENGINEERS.
REPRODUCTION OF THIS DRAWING FOR
REUSE ON ANOTHER PROJECT IS NOT
AUTHORIZED AND MAY BE CONTRARY TO
THE LAW.

WEINTERFECTION AND ALBUQUERQUE (GOLF), NM

STORE NO: 3317-221

SOB NUMBER: USRM-008534 PROTO: 39 WNM

ISSUE BLOCK

2 CCD2 05/13/2022

CHECKED BY: RJ

DRAWN BY: ZR

PROTO CYCLE: 09/24/2021

DOC DATE: 01/10/2022

DOCUMENTS WITHOUT SIGNATURE AND REQUIRED SEAL OF AOR/EOR ARE NOT FOR CONSTRUCTION



JAMES EDWARD TURNER
ARCHITECT OF RECORD

EXT ELEVATIONS

A009

									$\sim\sim$	$\sim\sim\sim$	$\sim\sim\sim$	$\sim\sim\sim$	$\sim$	
EXIST	ΓING S	SIGNA	AGE S	SCHE	DULE			}		SNAG			)	
FRONT SIGNAGE	QTY	LIGHTED	COLOR	SIZE	INDIVIDUAL AREA	TOTAL AREA		FRONT SIGNAGE		LIGHTED	COLOR	SIZE	INDIVIDUAL AREA	TOTAL AF
Walmart	1	LED	WHITE	51.7.0/0II	117.00 05 117.00 05	Walmart *(spark)	1	LED	WHITE	3'-6"	123.73 SF	123.73		
Neighborhood Market	1	LED	YELLOW	5'-7 3/8"	117.22 SF	117.22 SF	117.22 SET I─	Albuquerque Market	1	LED	YELLOW	1'-6"	37.45 SF	37.45
Pickup	1	LED	WHITE	2'-6"	66.76 SF	66.76 SF	1	Pickup	1	LED	WHITE	2'-6"	32.22 SF	32.22
*(spark)							] [	<pharmacy drive="" td="" thru<=""><td>1</td><td>N/A</td><td>WHITE</td><td>3'-8"</td><td>39.42 SF</td><td>39.42</td></pharmacy>	1	N/A	WHITE	3'-8"	39.42 SF	39.42
<pharmacy drive="" td="" thru<=""><td>1</td><td>N/A</td><td>WHITE</td><td>3'-4"</td><td>24.00 SF</td><td>24.00 SF</td><td></td><td>Address Signage #8511</td><td>1</td><td>N/A</td><td>BLACK</td><td>1'-0"</td><td>0.00 SF</td><td>0.00</td></pharmacy>	1	N/A	WHITE	3'-4"	24.00 SF	24.00 SF		Address Signage #8511	1	N/A	BLACK	1'-0"	0.00 SF	0.00
TOTAL FRONT SIGNAGE						207.98 SF		TOTAL FRONT SIGNAGE						171.80
DRIVE-THRU PHARMACY							1	DRIVE-THRU PHARMACY						
Pharmacy Drive Thru	1	N/A	WHITE	2'-0"	44.00 SF	44.00 SF		Pharmacy Drive Thru	1	N/A	WHITE	2'-0"	37.71 SF	37.71
Enter	1	N/A	WHITE	1'-0"	2.28 SF	2.28 SF	] [	Enter	1	N/A	WHITE	1'-0"	3.20 SF	3.20
Exit	1	N/A	WHITE	1'-0"	1.63 SF	1.63 SF	]	Exit	1	N/A	WHITE	1'-0"	2.29 SF	2.29
TOTAL DRIVE THRU SIGNAGE						47.91 SF		TOTAL DRIVE THRU SIGNAGE						43.20
TOTAL BUILDING SIGNAGE						255.89 SF	1	TOTAL BUILDING SIGNAGE						215.00

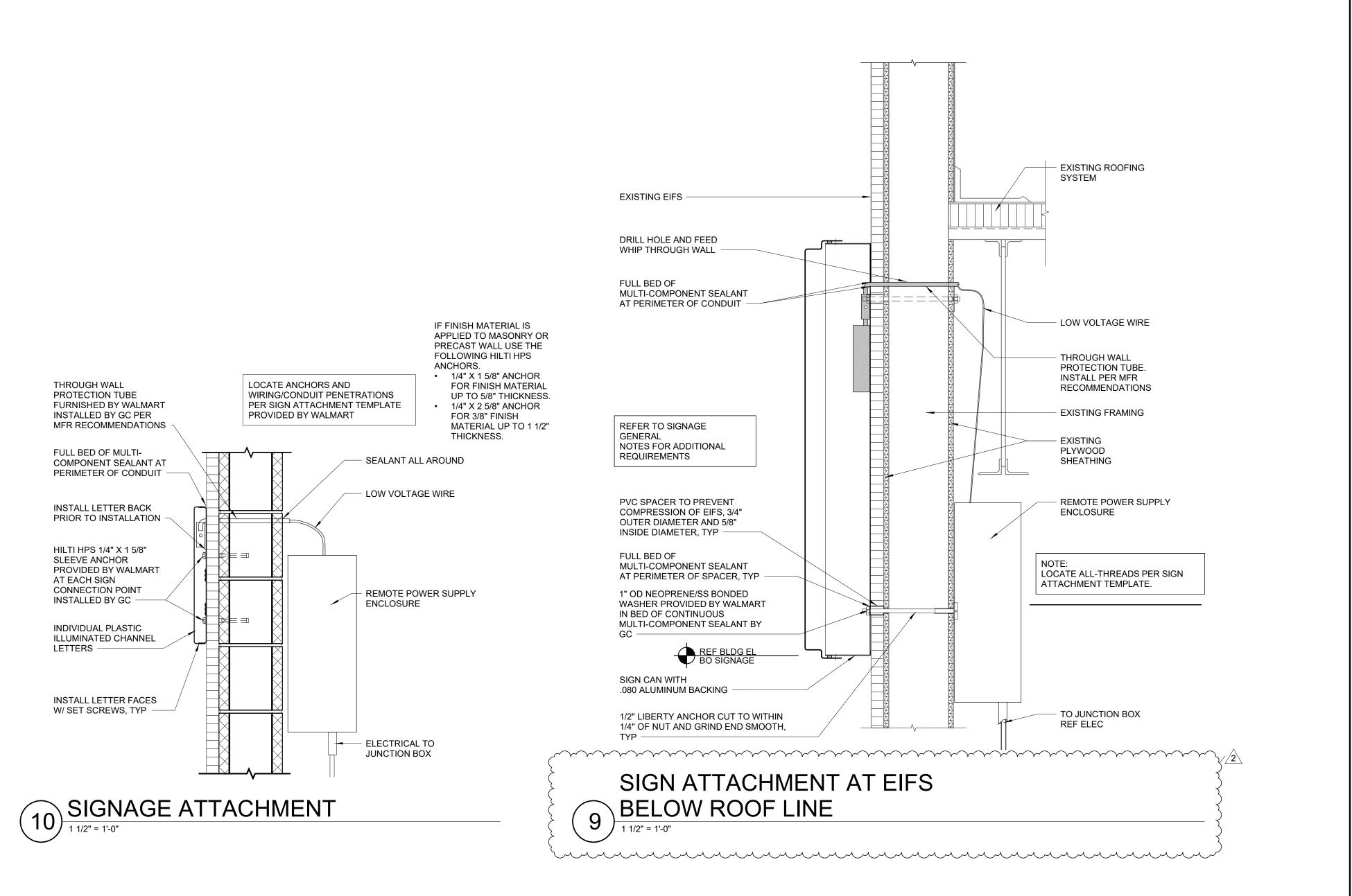
SIGNAGE GENERAL NOTE
----------------------

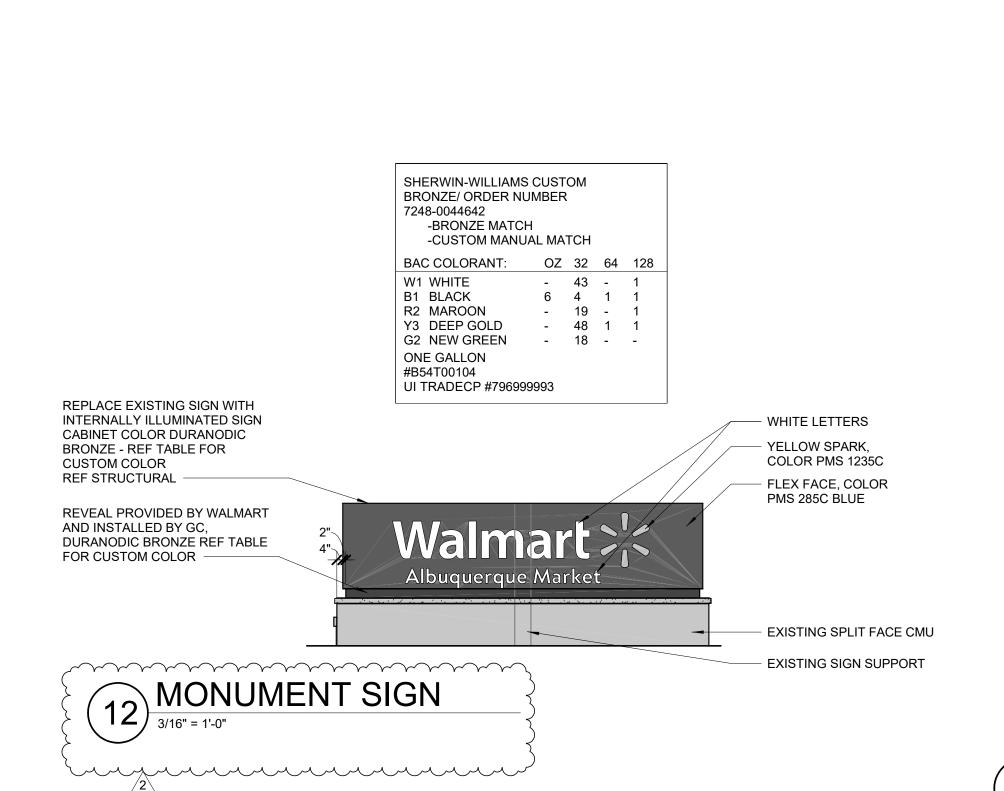
ALL EXISTING WALMART EXTERIOR SIGNAGE IS TO REMAIN IN PLACE ON THE BUILDING UNTIL THE GC SIGN COMPANY IS ONSITE. THE EXISTING SIGNAGE WILL THEN BE REMOVED, PATCH AND REPAIR WORK WILL BE COMPLETED AT SIGN LOCATIONS, AND NEW SIGNAGE WILL BE INSTALLED PER PLANS. A. A TEMPORARY BANNER WILL BE INSTALLED PRIOR TO REMOVAL OF EXISTING EXTERIOR SIGNAGE. BANNER WILL REMAIN IN PLACE UNTIL ALL MODIFICATIONS AND/OR REPAIRS HAVE BEEN COMPLETED AND NEW SIGNAGE IS INSTALLED.

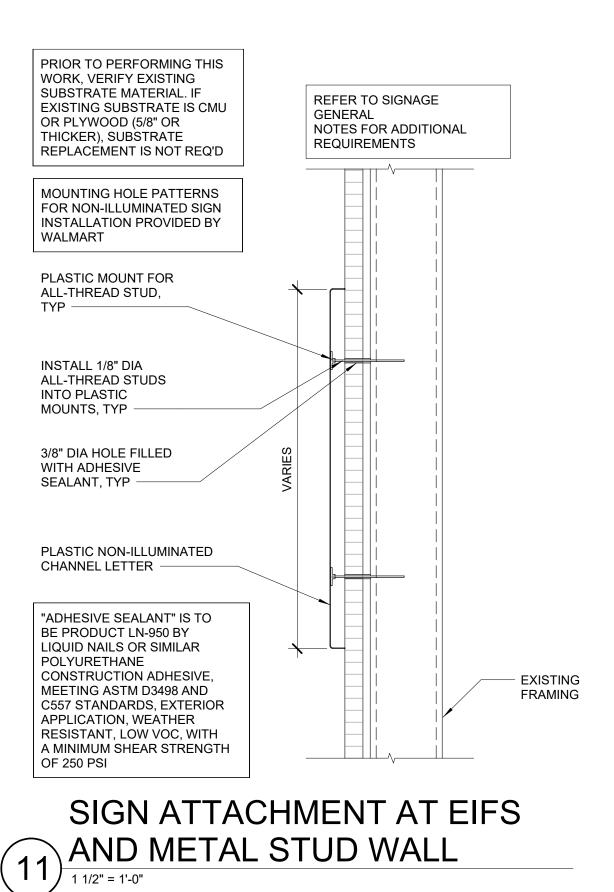
B. TEMPORARY BANNER WILL BE APPROXIMATELY 125 SF (5'X25'). C. EXTERIOR SIGN WORK NEEDS TO BE SCHEDULED, COORDINATED, AND COMPLETED DURING WEEK 6 OF THE CONSTRUCTION SCHEDULE.

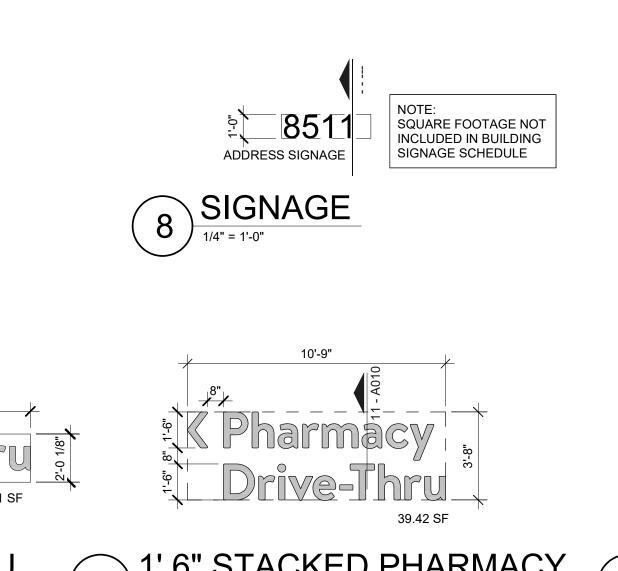
SIGNAGE FURNISHED BY WAL-MART AND INSTALLED BY GC.

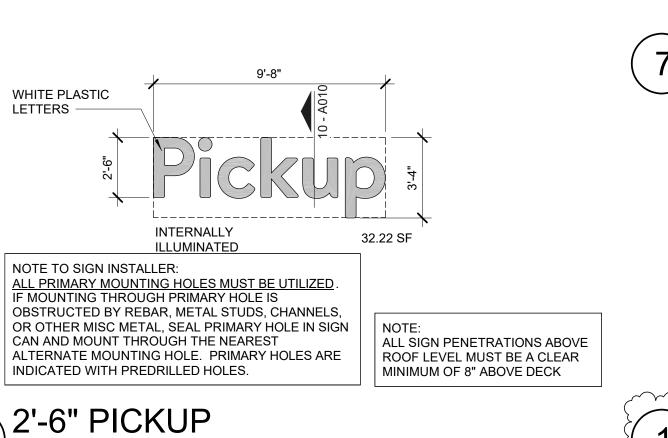
- GENERAL CONTRACTOR RESPONSIBILITIES A. BY END OF FIRST WEEK OF CONSTRUCTION, REVIEW EXISTING CONSTRUCTION WHERE SIGN(S) WILL BE INSTALLED. IF EXISTING CONDITIONS DO NOT MATCH SIGN ATTACHMENT DETAILS SHOWN, REQUEST APPROVAL FROM CONSTRUCTION MANAGER TO SUBMIT RFI IN ACCORDANCE WITH SECTION 01255. NOTE DIFFERENCES IN CONSTRUCTION, INCLUDING DIMENSIONS, AND INCLUDE PHOTOGRAPHS FOR CLARIFICATION.
  - B. PROVIDE SUBSTRATE SUITABLE FOR INSTALLATION OF SIGNAGE. REFER TO SIGN DETAILS FOR LIGHTED ID/LOGO SIGNS. . PROVIDE JUNCTION BOXES AND CIRCUITRY TO NEW "Walmart" and "spark"
  - SIGNAGE. EXISTING (8) BOXES FROM "WAL«MART" SIGNAGE MAY BE REUSED. D. NOT USED.
  - . NOT USED. F. VERIFY VOLTAGE AT CIRCUITS FEEDING LIGHTED SIGNAGE. REFER TO ELECTRICAL
  - G. MAKE FINAL TERMINATIONS ON LIGHTED SIGNAGE. H. REMOVE ALL LIT ID/LOGO SIGNS AND UNLIT EXTERIOR STUD MOUNTED BUILDING SIGNS. UNLESS NOTED OTHERWISE.
- MAKE REQUIRED EXTERIOR WALL PENETRATIONS, INSTALL CONDUIT, AND SEAL PENETRATIONS PER SPECIFICATION SECTION 07900. J. INSTALL SIGNAGE PER DETAILS.

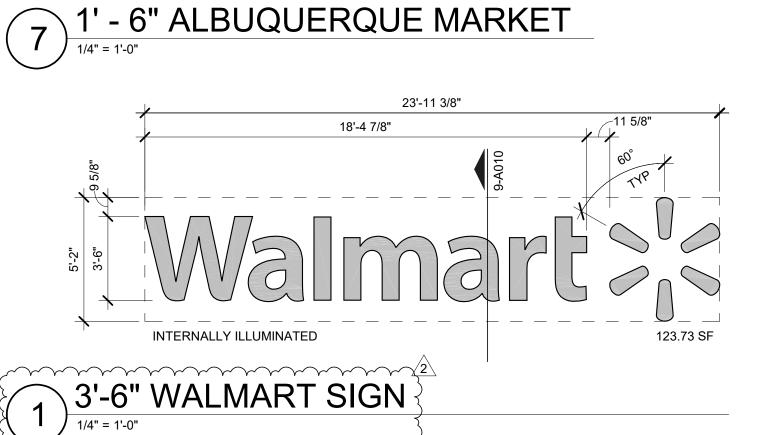












18'-9 7/8"

INTERNALLY ILLUMINATED



**ISSUE BLOCK** 

2 CCD2 05/13/2022

CHECKED BY:

DRAWN BY:

PROTO CYCLE: 09/24/2021

DOC DATE: 01/10/2022

DOCUMENTS WITHOUT

SIGNATURE AND REQUIRED

SEAL OF AOR/EOR ARE NOT FOR CONSTRUCTION

JAMES EDWARD TURNER ARCHITECT OF RECORD

**EXT DETAILS** 

A010

2'-6" PICKUP

1'-6" PHARMACY DRIVE-THRU 6) 1'-0" EXIT 5) 1'-0" ENTER

1' 6" STACKED PHARMACY