Date Submitted:	
Date Site Plan Approved:	
Date Preliminary Plat Approved:	
Date Preliminary Plat Expires:	

DRB Project No.

Figure 12

INFRASTRUCTURE LIST

EXHIBIT "A"

TO SUBDIVISION IMPROVEMENTS AGREEMENT DEVELOPMENT REVIEW BOARD (D.R.B.) REQUIRED INFRASTRUCTURE LIST

LA CUENTISTA SUBDIVISION PHASE 1, 2, 3, 4 & OFFSITE (TRACT B-1-A & B-2-A)

Following is a summary of PUBLIC/PRIVATE Infrastructure required to be constructed or financially guaranteed for the above development. This Listing is not necessarily a complete listing. During the SIA process and/or in the review of the construction drawings, if the DRC Chair determines that appurtenant items and/or unforeseen items have not been included in the infrastructure listing, the DRC Chair may include those items in the listing and related financial guarantee. Likewise, if the DRC Chair determines that appurtenant or non-essential items can be deleted from the listing, those items may be deleted as well as the related portions of the financial guarantees. All such revisions require approval by the DRC Chair, the User Department and agent/owner. If such approvals are obtained, these revisions to the listing will be incorporated administratively. In addition, any unforeseen items which arise during construction which which are necessary to complete the project and which normally are the Subdivider's responsibility will be required as a condition of project acceptance and close out by the City.

SIA Sequence #	COA DRC Project #	Size	Type of Improvement				Private Inspector	City Inspector	City Cnst Engineer
		PHASE 1 AI	ND NON-DEFERRED OFFSITE INFR	GUARANTY FOR ANY S	E ACCEPTED BY THE CITY PRIOR TO SPECIFIC PHASE.	J THE RELEASE OF FINANCIAL			
		PHASE 1 PUBLIC WATER	RLINE IMPROVEMENTS-PHASE 1						
		12" DIA (3WR)	WATERLINE W/ NEC. VALVES FH'S, MJ'S & RJ'S	TWAIN WAY	ROSA PARKS RD	TOLKIEN LANE	/	/	/
		8" DIA (3WR)	WATERLINE W/ NEC. VALVES FH'S, MJ'S & RJ'S	TWAIN WAY	TOLKIEN LANE	PHASE 1/ 2 BOUNDARY CHAUCER TRAIL	/	/	/
		8" DIA (3WR)	WATERLINE W/ NEC. VALVES FH'S, MJ'S & RJ'S	TOLKIEN LANE	SEUSS WAY PHASE 1/ 3 BOUNDARY	TWAIN WAY	/	1	/
		12" DIA (3WR)	WATERLINE W/ NEC. VALVES FH'S, MJ'S & RJ'S	BRONTE LANE	TWAIN WAY	PHASE 1/2 BOUNDARY-	/	1	/
		8" DIA (3WR)	WATERLINE W/ NEC. VALVES FH'S, MJ'S & RJ'S	SALINGER LANE	TOLKIEN LANE	PHASE 1/ 2 BOUNDARY/ CHAUCER TRAIL	/	/	/
		8" DIA (3WR)	WATERLINE W/ NEC. VALVES FH'S, MJ'S & RJ'S	SEUSS WAY	AZUCENA PLACE	PHASE 1/3 BOUNDARY TOLKIEN LANE	/	1	/
							/	/	/
							/	/	/
SIA	COA DRC	Size	Type of Improvement	Location	From	То	Private	City	City Cnst
Sequence #	Project #	PUBLIC SANITA	RY SEWER IMPROVEMENTS -PHASE 1				Inspector	Inspector	Engineer
		8" DIA	SANITARY SEWER W/ NEC. MH'S & SERVICES	TWAIN WAY	CHAUCER TRAIL PHASE 1/ 2 BOUNDARY	ROSA PARKS RD	/	/	/
		8" DIA	SANITARY SEWER W/ NEC. MH'S & SERVICES	TOLKIEN LANE	SEUSS WAY PHASE 1/ 3 BOUNDARY	TWAIN WAY	/	1	/
		8" DIA	SANITARY SEWER W/ NEC. MH'S & SERVICES	BRONTE LANE	PHASE 1/2 BOUNDARY	TWAIN WAY	/	/	/
		8" DIA	SANITARY SEWER W/ NEC.	SALINGER LANE	CHAUCER TRAIL	TOLKIEN LANE	1	/	/

* SANITARY SEWER LINES SHALL BE TERMINATED AT MANHOLES AND STANDARD LOCATIONS PER THE DPM. EXACT LOCATIONS TO BE DETERMINED AT DRC

AZUCENA PLACE

MH'S & SERVICES

MH'S & SERVICES

SANITARY SEWER W/ NEC.

8" DIA

PHASE 1/2 BOUNDARY

ROSA PARKS RD

SEUSS WAY

SIA Sequence #	COA DRC Project #

SIA

Sequence #

COA DRC

Size

Size	Type of Improvement	Location	From	То
PRIVATE STORM D	RAIN IMPROVMENTS-PHASE 1			
18-54"* DIA	RCP W/ NEC. MH'S, LATERALS & INLETS	TOLKIEN LANE	PHASE 1/ 3 BOUNDARY SEUSS WAY	POND
18" ** DIA	RCP W/ NEC. MH'S, LATERALS & INLETS	TWAIN WAY	LOWPOINT NEAR LOT 41	POND
18" ** DIA	RCP W/ NEC. MH'S, LATERALS & INLETS	TWAIN WAY	POND	ROSA PARKS RD
	POND (5.36 AC-FT)	EAST OF TWAIN WAY		

DRAINAGE POND SLOPES SHOULD BE STABILIZED AND POND BOTTOM SEEDED ACCORDING TO INTERIM SPEC 1013 SLOPE STABILATION AND SEEDING OR BETTER

NOTE: A GRADING AND DRAINAGE CERTIFICAITON OF THE APPROVED GRADING PLAN IS REQUIRED PRIOR TO THE RELEASE OF FINANCIAL GUARANTY

Location

ALL SLOPES ON HOA TRACTS TO BE STABILIZED IN ACCORDANCE WITH STD SPEC 1012 OR BETTER

** ACTUAL SIZE TO BE DETERMINED BY HGL AT DRC

Type of Improvement

Private Inspector	City Inspector	City Cnst Engineer
/	/	/
/	/	/
/	/	/
/	/	/
/	/	/
/	/	/

City

City Cnst

Private

Project #	0.20	Type of improvement	Location			Inspector	Inspector	Engineer
	PRIVATE ROADWAY	Y IMPROVEMENTS - PHASE 1						J.
	48' F-F MIN 6' MEDIAN MIN 20' INGRESS MIN 20' EGRESS	RESIDENTIAL PAVING W/ PCC CURB & GUTTER & PCC 5' WIDE SIDEWALK ON ONE SIDE†	SEUSS WAY	AZUCENA PLACE	TOLKIEN LANE	/	/	/
	32' F-F	RESIDENTIAL PAVING W/ PCC CURB & GUTTER & PCC 5' WIDE SIDEWALK ON BOTH SIDES*	TOLKIEN LANE	SEUSS WAY PHASE 1/3 BOUNDARY	TWAIN WAY	/	1	/
	28' F-F	RESIDENTIAL PAVING W/ PCC CURB & GUTTER & PCC 5' WIDE SIDEWALK ON BOTH SIDES*	BRONTE LANE	TWAIN WAY	PHASE 1/2 BOUNDARY	/	1	/
	48' F-F 6' MEDIAN 20' INGRESS 22' EGRESS	RESIDENTIAL PAVING W/ PCC CURB & GUTTER & PCC 5' WIDE SIDEWALK ON ONE SIDE†	TWAIN WAY	ROSA PARKS PLACE	TOLKIEN LANE	/	/	/
	28' F-F	RESIDENTIAL PAVING W/ PCC CURB & GUTTER & PCC 5' WIDE SIDEWALK ON BOTH SIDES*	TWAIN WAY	TOLKIEN LANE	PHASE 1/ 2 BOUNDARY CHAUCER TRAIL	/	/	/
	28' F-F	RESIDENTIAL PAVING W/ PCC CURB & GUTTER & PCC 5' WIDE SIDEWALK ON BOTH SIDES*	SALINGER LANE	TOLKIEN LANE	PHASE 1/ 2 BOUNDARY CHAUCER TRAIL	/	1	/
	28' F-F	RESIDENTIAL PAVING W/ PCC CURB & GUTTER & PCC 5' WIDE SIDEWALK ON BOTH SIDES*	CHAUCER TRAIL	PHASE 1/3 BOUNDARY	TWAIN WAY	/	1	/
	NOTE:	STREET LIGHTS AS REQUIRED PER				/	1	/
	*ALL SIDEWALKS	TO BE DEFERRED ALONG FRONTAGE E WAIVED ON ONE SIDE OF THE ROAD	OF LOTS			/	/	/
	**PROVIDE / INST	ALL THE NECESSARY ROADWAY SIGN	NAGE ASSOCIATED W/ THE DEVELOP	MENT AS APPROVED BY THE CITY	DRC	/	/	/

From

То

SIA Sequence #	COA DRC Project #	Size	Type of Improvement	Location	From	То	Private Inspector	City Inspector	City Cnst Engineer
	,	OFFSITE PUBLI	C IMPROVEMENTS-PHASE 1						
		8" DIA (3WR)	WATERLINE W/ NEC. VALVES FH'S, MJ'S & RJ'S	AZUCENA PLACE	ROSA PARKS RD	SEUSS WAY	/	/	/
		20' FACE TO EOP	RESIDENTIAL PAVING W/ PCC CURB & GUTTER & PCC 5' WIDE SIDEWALK ON ONE SIDE	AZUCENA PLACE	ROSA PARKS RD	SEUSS WAY	/		/
		VARIES 6'-14' FACE TO EOP	COLLECTOR PAVING W/ PCC CURB & GUTTER & PCC 5' WIDE SIDEWALK ON ONE SIDE	ROSA PARKS ROAD	AZUCENA PLACE	EAST BOUNDARY LINE	/	/	/
							/	1	/
							/	/	/

PHASE 1 AND PHASE 1 OFFSITE INFRASTRUCTURE MUST ALL BE ACCEPTED BY THE CITY PRIOR TO THE RELEASE OF FINANCIAL GUARANTY FOR ANY SPECIFIC PHASE

SIA Sequence #	COA DRC Project #	Size	Type of Improvement	Location	From	То	Private Inspector	City Inspector	City Cnst Engineer
·		PUBLIC WATER	RLINE IMPROVEMENTS-PHASE 2						C C
		8" DIA (3WR)	WATERLINE W/ NEC. VALVES FH'S, MJ'S & RJ'S	ANGELOU LANE	PHASE 2/4 BOUNDARY	PEDESTRIAN/ WL EASEMENT BTW LOT 64/65	/	/	/
		12" DIA (3WR)	WATERLINE W/ NEC. VALVES FH'S, MJ'S & RJ'S	BRONTE LANE	PEDESTRIAN/ WL EASEMENT BTW LOT 64/65	PHASE 1/ 2 BOUNDARY	/	/	/
		8" DIA (3WR)	WATERLINE W/ NEC. VALVES FH'S, MJ'S & RJ'S	TWAIN WAY	PHASE 1/ 2 BOUNDARY CHAUCER TRAIL	ANGELOU LANE	/	/	/
		8" DIA (3WR)	WATERLINE W/ NEC. VALVES FH'S, MJ'S & RJ'S	SALINGER LANE	PHASE 1/2 BOUNDARY CHAUCER TRAIL	ANGELOU LANE	/	/	/
		12" DIA (3WR)	WATERLINE W/ NEC. VALVES FH'S, MJ'S & RJ'S	PEDESTRIAN/ WL EASEMENT BTW LOT 64/65	ANGELOU LANE	NORTH PROPERTY LINE	/	/	/
							/	1	/

Size	Type of Improvement	Location	From	То
PUBLIC SANITAR	RY SEWER IMPROVEMENTS -PH	ASE 2		
8" DIA	SANITARY SEWER W/ NEC. MH'S & SERVICES	BRONTE LANE	ANGELOU LANE	PHASE 1/2 BOUNDARY CHAUCER TRAIL
8" DIA	SANITARY SEWER W/ NEC. MH'S & SERVICES	ANGELOU LANE	PHASE 2/4 BOUNDARY	BRONTE LANE
8" DIA	SANITARY SEWER W/ NEC. MH'S & SERVICES	TWAIN WAY	LOT 90	PHASE 1/ 2 BOUNDARY CHAUCER TRAIL
8" DIA	SANITARY SEWER W/ NEC. MH'S & SERVICES	SALINGER LANE	LOT 104	PHASE 1/ 2 BOUNDARY CHAUCER TRAIL

Private Inspector	City Inspector	City Cnst Engineer
/	/	/
/	/	/
/	/	/
/	/	/
/	/	/

* SANITARY SEWER LINES SHALL BE TERMINATED AT MANHOLES AND STANDARD LOCATIONS PER THE DPM. EXACT LOCATIONS TO BE DETERMINED AT DRC

SIA Sequence #	COA DRC Project #	Size	Type of Improvement	Location	From	То	Private Inspector	City Inspector	City Cnst Engineer
		PRIVATE STOP	RM DRAIN IMPROVMENTS-PHASE 2						
		18"-24"* DIA	RCP W/ NEC. MH'S, LATERALS & INLETS	ANGELOU LANE	SALINGER LANE	LOWPOINT NEAR LOT 67	/	1	/
		9' WIDE	SWALE 2	POND HOA TRACT	ANGELOU LANE LOWPOINT NEAR LOT 67	PHASE 1 NEAR LOT 37	/	1	/
							/	1	/
		NOTE: A GRADING AND DRAINAGE CERTIFICAITON OF THE APPROVED GRADING PLAN IS REQUIRED PRIOR TO THE RELEASE OF FINANCIAL GUARANTY					/	/	/
			ALL SLOPES ON HOA TRACTS TO	BE STABILIZED IN ACCORDA	NCE WITH STD SPEC 1012 OR BETTER		/	1	/
			** ACTUAL SIZE TO BE DETERMINED	D BY HGL AT DRC					

City Cnst Engineer

/

1

1

1

1

1

1

SIA Sequence #	COA DRC Project #	Size	Type of Improvement	Location	From	То	Private Inspector	City Inspector
ecquence "		PRIVATE ROAD	WAY IMPROVEMENTS - PHASE 2				mepeeter	mepeeter
		28' F-F	RESIDENTIAL PAVING W/ PCC CURB & GUTTER & PCC 5' WIDE SIDEWALK†* ON BOTH SIDES*	BRONTE LANE	PHASE 1/2 BOUNDARY	ANGELOU LANE	/	1
		28' F-F	RESIDENTIAL PAVING W/ PCC CURB & GUTTER & PCC 5' WIDE SIDEWALK ON BOTH SIDES*	ANGELOU LANE	BRONTE LANE	PHASE 2/ 4 BOUNDARY	/	/
		28' F-F	RESIDENTIAL PAVING W/ PCC CURB & GUTTER & PCC 5' WIDE SIDEWALK ON BOTH SIDES*	TWAIN WAY	PHASE 1/2 BOUNDARY	ANGELOU LANE	/	/
		28' F-F	RESIDENTIAL PAVING W/ PCC CURB & GUTTER & PCC 5' WIDE SIDEWALK ON BOTH SIDES*	SALINGER LANE	PHASE 1/2 BOUNDARY	ANGELOU LANE	/	/
		5'	TRAIL	PEDESTRIAN EASEMENT BTW LOT 64/65	ANGELOU LANE	NORTHERN BOUNDARY	/	/
							/	/
		NOTE:	S TO BE DEFERRED ALONG FRONTAG STREET LIGHTS AS REQUIRED PE STALL THE NECESSARY ROADWAY SIG	R THE COA DPM	PMENT AS APPROVED BY THE CIT	Y DRC	/	/

Γ	SIA Sequence #	COA DRC Project #	Size	Type of Improvement	Location	From	То	Private Inspector	City Inspector	City Cnst Engineer
			OFFSITE PUBLI	C IMPROVEMENTS-PHASE 2				mspector	mapeetor	Engineer
			15' WIDE	SWALE 1 APPROX. 850 LF	NORTH OF NORTHERN BOUNDARY	CULVERT CROSSING AT PASEO DEL NORTE	EAST PROPERTY LINE	/	/	/
								/	/	/
								1	1	1

PHASE 1 AND PHASE 1 OFFSITE INFRASTRUCTURE MUST ALL BE ACCEPTED BY THE CITY PRIOR TO THE RELEASE OF FINANCIAL GUARANTY

FOR ANY SPECIFIC PHASE.

SIA	COA DRC	-
Sequence #	Project #	
		PUBL
	L1	
		;
		1
		(
		1
P		-

~

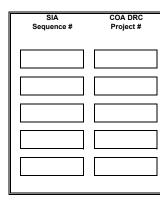
Size

Type of Improvement

Size	Type of Improvement	Location	From	То	Private Inspector	City Inspector
BLIC WATER	RLINE IMPROVEMENTS-PHASE 3					
8" DIA (3WR)	WATERLINE W/ NEC. VALVES FH'S, MJ'S & RJ'S	TOLKIEN LANE	PHASE 1/3 BOUNDARY SEUSS WAY	LOT 168	/	/
8" DIA (4W)	WATERLINE W/ NEC. VALVES FH'S, MJ'S & RJ'S	TOLKIEN LANE	STEINBECK WAY	PEDESTRIAN/ WL EASEMENT BTW LOT 167 AND 168	/	/
12" DIA (4W)	WATERLINE W/ NEC. VALVES FH'S, MJ'S & RJ'S	VONNEGUT LANE	PEDESTRIAN/ WL EASEMENT BTW LOT 167 AND 168	PHASE 3/ 4 BOUNDARY	/	/
8" DIA (4W)	WATERLINE W/ NEC. VALVES FH'S, MJ'S & RJ'S	STEINBECK WAY	TOLKIEN LANE	PHASE 3/ 4 BOUNDARY CHAUCER TRAIL	/	/
8" DIA (3WR)	WATERLINE W/ NEC. VALVES FH'S, MJ'S & RJ'S	STEINBECK WAY	TOLKIEN LANE	PHASE 3/ 4 BOUNDARY CHAUCER TRAIL	/	/
8" DIA (3WR)	WATERLINE W/ NEC. VALVES FH'S, MJ'S & RJ'S	CHAUCER TRAIL	STEINBECK WAY	SEUSS WAY	/	/
8" DIA (3WR)	WATERLINE W/ NEC. VALVES FH'S, MJ'S & RJ'S	SEUSS WAY	TOLKIEN LANE	PHASE 3/ 4 BOUNDARY CHAUCER TRAIL	/	/
12" DIA (4W)	WATERLINE W/ NEC. VALVES FH'S, MJ'S & RJ'S	PEDESTRIAN/WL EASEMENT BTW LOT 167 AND 168	VONNEGUT LANE	FRAMBUESA ROAD	/	/
					1	1

-

То



s	Size	Type of Improvement	Location	From	То
PUBLIC	SANITARY	SEWER IMPROVEMENTS -PHASE	<u>3</u>		
8"	DIA	SANITARY SEWER W/ NEC. MH'S & SERVICES	TOLKIEN LANE	VONNEGUT LANE	PHASE 1/3 BOUNDARY
8"	DIA	SANITARY SEWER W/ NEC. MH'S & SERVICES	SEUSS WAY	PHASE 3/ 4 BOUNDARY CHAUCER TRAIL	TOLKIEN LANE
8"	DIA	SANITARY SEWER W/ NEC. MH'S & SERVICES	STEINBECK WAY	PHASE 3/ 4 BOUNDARY CHAUCER TRAIL	TOLKIEN LANE
8"	DIA	SANITARY SEWER W/ NEC. MH'S & SERVICES	VONNEGUT LANE	PHASE 3/ 4 BOUNDARY	TOLKIEN LANE

Private Inspector	City Inspector	City Cnst Engineer
/	/	1
/	/	1
1	/	1
/	/	1
1	/	1

City Cnst Engineer

1


1

1

1

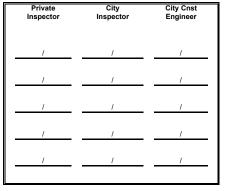
* SANITARY SEWER LINES SHALL BE TERMINATED AT MANHOLES AND STANDARD LOCATIONS PER THE DPM. EXACT LOCATIONS TO BE DETERMINED AT DRC

Location



18-24"*	RCP W/ NEC. MH'S, LATERALS	TOLKIEN LANE	VONNEGUT LANE	PHASE 1/ 3 BOUNDARY
DIA	& INLETS		NEAR LOT 151/152	SEUSS WAY
18-24"*	RCP W/ NEC. MH'S, LATERALS	SEUSS WAY	NEAR LOT 119	TOLKIEN LANE
DIA	& INLETS			
NOTE:	A GRADING AND DRAINAGE CERT TO THE RELEASE OF FINANCIAL (D GRADING PLAN IS REQUIRED PRIOR	1

From



SIA Sequence #	COA DRC Project #	Size	Type of Improvement	Location	From	То	Private Inspector	City Inspector	City Cnst Engineer
		PRIVATE ROAD	WAY IMPROVEMENTS - PHASE 3						
		32' F-F	RESIDENTIAL PAVING W/ PCC CURB & GUTTER & PCC 5' WIDE SIDEWALK ON BOTH SIDES*	TOLKIEN LANE	SEUSS WAY PHASE 1/3 BOUNDARY	STEINBECK WAY	/	/	
		28' F-F	RESIDENTIAL PAVING W/ PCC CURB & GUTTER & PCC 5' WIDE SIDEWALK ON BOTH SIDES*	TOLKIEN LANE	STEINBECK WAY	VONNEGUT LANE	/	/	/
		28' F-F	RESIDENTIAL PAVING W/ PCC CURB & GUTTER & PCC 5' WIDE SIDEWALK ON BOTH SIDES*	VONNEGUT LANE	TOLKIEN LANE	PHASE 3/ 4 BOUNDARY	/	/	/
		28' F-F	RESIDENTIAL PAVING W/ PCC CURB & GUTTER & PCC 5' WIDE SIDEWALK ON BOTH SIDES*	STEINBECK WAY	TOLKIEN LANE	PHASE 3/ 4 BOUNDARY CHAUCER TRAIL	/	/	/
		28' F-F	RESIDENTIAL PAVING W/ PCC CURB & GUTTER & PCC 5' WIDE SIDEWALK ON BOTH SIDES*	SEUSS WAY	TOLKIEN LANE	PHASE 3/ 4 BOUNDARY CHAUCER TRAIL	/	/	1
		28' F-F	RESIDENTIAL PAVING W/ PCC CURB & GUTTER & PCC 5' WIDE SIDEWALK ON BOTH SIDES*	CHAUCER TRAIL	STEINBECK WAY	PHASE 1/ 3 BOUNDARY	/	/	1
		5'	TRAIL	PEDESTRIAN EASEMENT BTW LOT 167/168	VONNEGUT LANE	WESTERN BOUNDARY FRAMBUESA RD	/	/	/
							/	/	/
		NOTE:	KS TO BE DEFERRED ALONG FRONTAG STREET LIGHTS AS REQUIRED PE	R THE COA DPM			/	/	1

NOTE: STREET LIGHTS AS REQUIRED PER THE COA DPM **PROVIDE / INSTALL THE NECESSARY ROADWAY SIGNAGE ASSOCIATED W/ THE DEVELOPMENT AS APPROVED BY THE CITY DRC

SIA Sequence #	COA DRC Project #	Size	Type of Improvement <u>IMPROVEMENTS-PHASE 3</u>	Location	From	То	Private Inspector	City Inspector	City Cnst Engineer
		12" DIA (4W)	WATERLINE W/ NEC. VALVES FH'S, MJ'S & RJ'S	FRAMBUESA ROAD	ROSA PARKS RD	PHASE 3/4 BOUNDARY	/	/	/
		8" DIA (3WR)	WATERLINE W/ NEC. VALVES FH'S, MJ'S & RJ'S	AZUCENA PLACE	PRV NEAR INTERSECTION OF FRABUESA	SUESS WAY	/	/	/
		10" PRV	PRESSURE REDUCING VALVE	PUBLIC WL EASEMENT ON HOA TRACT 26; FRABUESA & AZUCENA			/	/	/
							/	1	/

PHASE 1, PHASE 2, PHASE 3 AND NON-DEFERRED OFFSITE INFRASTRUCTURE MUST ALL BE ACCEPTED BY THE CITY PRIOR TO THE RELEASE OF FINANCIAL GUARANTY FOR ANY SPECIFIC PHASE.

SIA Sequence #	COA DRC Project #

Size	Type of Improvement	Location	From	То								
PUBLIC WATERLINE IMPROVEMENTS-PHASE 4												
8" DIA (4W)	WATERLINE W/ NEC. VALVES FH'S, MJ'S & RJ'S	ANGELOU LANE	FAULKNER WAY	LOT 218/219								
8" DIA (4W)	WATERLINE W/ NEC. VALVES FH'S, MJ'S & RJ'S	FAULKNER WAY	ANGELOU LANE	VONNEGUT LANE								
12" DIA (4W)	WATERLINE W/ NEC. VALVES FH'S, MJ'S & RJ'S	VONNEGUT LANE	FAULKNER WAY	PHASE 3/4 BOUNDARY								
8" DIA (4W)	WATERLINE W/ NEC. VALVES FH'S, MJ'S & RJ'S	STEINBECK WAY	ANGELOU LANE	PHASE 3/ 4 BOUNDARY CHAUCER TRAIL								
8" DIA (3WR)	WATERLINE W/ NEC. VALVES FH'S, MJ'S & RJ'S	SEUSS WAY	ANGELOU LANE	PHASE 3/ 4 BOUNDARY CHAUCER TRAIL								
8" DIA (3WR)	WATERLINE W/ NEC. VALVES FH'S, MJ'S & RJ'S	ANGELOU LANE	SEUSS WAY	PHASE 2/ 4 BOUNDARY								

Private Inspector	City Inspector	City Cnst Engineer
/	/	/
/	/	/
1	/	/
/	/	/
/	1	/
/	/	/
/	/	/

SIA	COA DRC	Size	Type of Improvement	Location	From	То
Sequence #	Project #		ARY SEWER IMPROVEMENTS -PH			
		FUBLIC SANIT	ART SEWER IMPROVEMENTS -PH	<u>A3E 4</u>		
		8" DIA	SANITARY SEWER W/ NEC. MH'S & SERVICES	ANGELOU LANE	PHASE 2/ 4 BOUNDARY	FAULKNER WAY
		8" DIA	SANITARY SEWER W/ NEC. MH'S & SERVICES	FAULKNER WAY	ANGELOU LANE	VONNEGUT LANE
		8" DIA	SANITARY SEWER W/ NEC. MH'S & SERVICES	VONNEGUT LANE	FAULKNER WAY	PHASE 3/4 BOUNDARY
		8" DIA	SANITARY SEWER W/ NEC. MH'S & SERVICES	SEUSS WAY	LOT 221	PHASE 3/ 4 BOUNDARY CHAUCER TRAIL
		8" DIA	SANITARY SEWER W/ NEC. MH'S & SERVICES	STEINBECK WAY	LOT 248	PHASE 3/ 4 BOUNDARY CHAUCER TRAIL
		* SANITARY SEW AT DRC	ER LINES SHALL BE TERMINATED AT	MANHOLES AND STANDARD LC	DCATIONS PER THE DPM. EXACT LOCAT	IONS TO BE DETERMINED

Private Inspector	City Inspector	City Cnst Engineer
/	/	/
/	/	/
/	/	/
1	/	/
/	/	/
/	/	/

SIA Sequence #	COA DRC Project #	Size	Type of Improvement	Location	From	То	Private Inspector	City Inspector	City Cnst Engineer
		PRIVATE DRAI	N IMPROVMENTS-PHASE 4						
		NOTE:	A GRADING AND DRAINAGE TO THE RELEASE OF FINANC		OVED GRADING PLAN IS REQUIRED	PRIOR	/	/	1
			ALL SLOPES ON HOA TRACT	S TO BE STABILIZED IN ACCO	RDANCE WITH STD SPEC 1012 OR BE	ETTER	/	/	1

SIA Sequence #	COA DRC Project #	Size	Type of Improvement	Location	From	То	Private Inspector	City Inspector	City Cnst Engineer	
		PRIVATE ROAD	WAY IMPROVEMENTS - PHASE 4						c .	
		28' F-F	RESIDENTIAL PAVING W/ PCC CURB & GUTTER & PCC 5' WIDE SIDEWALK†* ON BOTH SIDES*	ANGELOU LANE	PHASE 2/ 4 BOUNDARY	FAULKNER WAY	/	/	/	
		28' F-F	RESIDENTIAL PAVING W/ PCC CURB & GUTTER & PCC 5' WIDE SIDEWALK ON BOTH SIDES*	FAULKNER WAY	ANGELOU LANE	VONNEGUT LANE	/	/	/	
		28' F-F	RESIDENTIAL PAVING W/ PCC CURB & GUTTER & PCC 5' WIDE SIDEWALK ON BOTH SIDES*	VONNEGUT LANE	FAULKNER WAY	PHASE 3/ 4 BOUNDARY	/	/	/	
		28' F-F	RESIDENTIAL PAVING W/ PCC CURB & GUTTER & PCC 5' WIDE SIDEWALK ON BOTH SIDES*	SEUSS WAY	ANGELOU LANE	PHASE 3/ 4 BOUNDARY CHAUCER TRAIL	/	/	/	
		28' F-F	RESIDENTIAL PAVING W/ PCC CURB & GUTTER & PCC 5' WIDE SIDEWALK ON BOTH SIDES*	STEINBECK WAY	ANGELOU LANE	PHASE 3/ 4 BOUNDARY CHAUCER TRAIL	/	/	/	
		5'	TRAIL	PEDESTRIAN EASEMENT BTW LOT 200/201	ANGELOU LANE	NORTHERN BOUNDARY	/	/	/	
							/	/	/	
	*ALL SIDEWALKS TO BE DEFERRED ALONG FRONTAGE OF LOTS NOTE: STREET LIGHTS AS REQUIRED PER THE COA DPM *PROVIDE / INSTALL THE NECESSARY ROADWAY SIGNAGE ASSOCIATED W/ THE DEVELOPMENT AS APPROVED BY THE CITY DRC									

SIA Sequence #	COA DRC Project #	Size	Type of Improvement	Location	From	То
Sequence #	rioject#	OFFSITE PUBLI	C IMPROVEMENTS-PHASE 4			
		12" DIA (4W)	WATERLINE W/ NEC. VALVES FH'S, MJ'S & RJ'S	FRAMBUESA ROAD	PHASE 3/4 BOUNDARY	VALIENTE ROAD
		12" DIA (4W)	WATERLINE W/ NEC. VALVES FH'S, MJ'S & RJ'S	VALIENTE ROAD	FRAMBUESA ROAD	URRACA STREET
		12" DIA (4W)	WATERLINE W/ NEC. VALVES FH'S, MJ'S & RJ'S	URRACA STREET	VALIENTE ROAD	AVENIDA DE JAIMITO
		12" DIA (4W)	WATERLINE W/ NEC. VALVES FH'S, MJ'S & RJ'S	WL EASEMENT EAST OF LOT 194	VALIENTE ROAD	VONNEGUT LANE

Private Inspector	City Inspector	City Cnst Engineer
/	/	/
/	/	/
/	/	/
/	/	/
/	/	/

Γ	SIA Sequence #	COA DRC Project #	Size	Type of Improvement	Location	From	То	Private Inspector	City Inspector	City Cnst Engineer
			DEFFERED OFFSI	TE PUBLIC IMPROVEMENTS				mepeeter	mepeeter	
			15" APPROX. 2140'LF	SANITARY SEWER W/ NEC. MH'S & SERVICES	51' UTILITY EASEMENT AT NORTH BOUNDARY	WEST BOUNDARY	EAST BOUNDARY	/	/	/
			42" DIA APPROX 760 LF	RCP W/ NEC. MH'S	51' UTILITY EASEMENT AT NORTH BOUNDARY	EAST BOUNDARY	760 LF WEST OF EAST BOUNDARY	/	1	/
			12' WIDE APPROX 760 LF	WEST BOUND LANE W/ C&G AND 10' BICYCLE TRAIL	PASEO DEL NORTE	EAST BOUNDARY	760 LF WEST OF EAST BOUNDARY		/	1
								/	/	/

AGENT/OWNER	DEVELOPMENT REVIEW BOARD MEMBER APPROVALS			
YOLANDA PADILLA MOYER, P.E PREPARED BY: PRINT NAME	DRB CHAIR	DATE	PARKS & RECREATION	DATE
BOHANNAN HUSTON INC. FIRM:	TRANSPORTATION DEVELOPMENT	DATE	AMAFCA	DATE
SIGNATURE	ABCWUA	DATE	CITY ENGINEER	DATE
MAXIMUM TIME ALLOW TO CONSTRUCT IMPROVEMENTS WITHOUT A DRB EXTENSION	CODE ENFORCEMENT	DATE		DATE

DESIGN REVIEW COMMITTEE REVISIONS

REVISION	DATE	DRC CHAIR	USER DEPARTMENT		AGENT/OWNER

T