
CITY OF ALBUQUERQUE

Planning Department Brennon Williams, Director



February 11, 2020

Rob Rayner R2 Architectural Design and Consulting LLC. PO Box 448 Albuquerque, NM 87103

RE: Master Tech Auto

304 Candelaria NW

Grading Plan Stamp Date: 2/4/20

Hydrology File: G14D093

Dear Mr. Rayner:

Based on the submittal received on 2/6/20, this project is approved for Building Permit.

PO Box 1293

Prior to Certificate of Occupancy (For Information):

Albuquerque

1. Engineer's Certification, per the DPM Chapter 22.7: *Engineer's Certification Checklist For Non-Subdivision is required.*

NM 87103

www.cabq.gov

2. A Bernalillo County Recorded <u>Drainage Covenant (No Public Easement)</u> is required for the stormwater control pond. The original notarized form, exhibit A (legible on 8.5x11 paper), and recording fee (\$25, payable to Bernalillo County) must be turned into DRC (4th, Plaza del Sol) for routing. Please contact Charlotte LaBadie (clabadie@cabq.gov, 924-3996) regarding the routing and recording process for covenants. The routing and recording process for covenants can take a month or longer; Hydrology recommends beginning this process as soon as possible as to not delay approval for certificate of occupancy.

If you have any questions, please contact me at 924-3695 or dpeterson@cabq.gov.

Sincerely,

Dana Peterson, P.E.

Senior Engineer, Planning Dept. Development Review Services

TABLE 1. PRECIPITATION ZONES				
ZONE	LOCATION			
1	West of the Rio Grande			
2	Between the Rio Grande and San Mateo			
3	Between San Mateo and Eubank, North of Interstate 40; and between San Mateo and the East boundary of Range 4 East, South of Interstate 40			
4	East of Eubank, North of Interstate 40; and East of the East boundary of Range 4 East, South of Interstate 40			

TABLE 2. LAND TREATMENTS

TREATMENT | LAND CONDITION

Soil un-compacted by human activity with 0 to 10 percent slopes

Native grasses, weeds and shrubs in typical densities with minimal disturbance to grading, ground cover and infiltration capacity

Irrigated lawns, parks and golf courses with 0 to 10 percent slopes.

Native grasses, weeds and shrubs, and soil un-compacted by human activity with slopes greater than 10 percent and less than 20 percent.

Soil compacted by human activity. Minimum vegetation. Unpaved parking, roads, trails. Most vacant lots. Gravel or rock on plastic (desert landscaping). Irrigated lands and parks with slopes greater than 10 percent. Native grasses, weeds and shrubs, and soil un-compacted by human activity with slopes at 20 percent or greater. Native grass, weed and shrub areas with clay or clay loam soils and other soils of very low permeability as classified by SCS Hydrologic Soil Group D.

Impervious areas, pavement and roofs.

TAB	L E 3 . EXCE	SS PRECIF		E (Inches) - 6 Hour Storm		TABL	E 4. PEAK INTENSITY
ZONE	100-YR						(IN/ HR at tc= 0.2 hour)
	[2-YR., 10-YR.]					ZONE	100-YR
	LAND TREATMENT TYPE						[2-YR., 10-YR.]
	А	В	С	D			INTENSITY
1	0.44	0.67	0.99	1.97		1	4.7 [1.84, 3.14]
	[0.00, 0.08]	[0.01, 0.22]	[0.12, 0.44]	[0.72, 1.24]			
2	0.53	0.78	1.13	2.12		2	5.05
	[0.00, 0.13]	[0.02, 0.28]	[0.15, 0.52]	[0.79, 1.34]			[2.04, 3.41]
3	0.66	0.92	1.29	2.36		3	5.38 [2.21, 3.65]
	[0.00, 0.19]	[0.06, 0.36]	[0.20, 0.62]	[0.89, 1.50]			
4	0.8	1.08	1.46	2.64		4	5.61
	[0.02, 0.28]	[0.11, 0.46]	[0.27, 0.73]	[1.01, 1.69]			[2.34, 3.83]

TABLE 5. PEAK DISCHARGE (cfs/acre)				
ZONE		TREA	100- YR.	
		[2-YR., 10-YR.]		
	Α	В	С	D
1	1.29	2.03	2.87	4.37
	[0.00, 0.24]	[0.03, 0.76]	[0.47, 1.49]	[1.69, 2.89]
2	1.56	2.28	3.14	4.70
	[0.00, 0.38]	[0.08, 0.95]	[0.60, 1.71]	[1.86, 3.14]
3	1.87	2.60	3.45	5.02
	[0.00, 0.58]	[0.21, 1.19]	[0.78, 2.00]	[2.04, 3.39]
4	2.20	2.92	3.73	5.25
	[0.00, 0.87]	[0.38, 1.45]	[1.00, 2.26]	[2.17, 3.57]

DESIGN CALCULATIONS:

SITE AREA = 21291 SQ. FT. = 0.489 ACRE ZONE: TWO (2)

	EXCESS PRECIPITATION	PEAK DISCHARGE		
TREATMENT A	0.53 in.	1.56 cfs/ac.		
TREATMENT B	0.78 in.	2.28 cfs/ac.		
TREATMENT C	1.13 in.	3.14 cfs/ac.		
TREATMENT D	2.12 in.	4.70 cfs/ac.		
<u> </u>	EXISTING CONDITIONS	PROPOSED CONDITIONS		
	AREA	AREA		
TREATMENT A	0.000 ac.	0.000 ac.		
TREATMENT B	0.000 ac.	0.000 ac.		
TREATMENT C	0.489 ac.	0.067 ac.		
TREATMENT D	0.000 ac.	0.422 ac.		
EXISTING EXCESS PRECIPITATION				

Weighted E = $[0.53 \times 0.00 + 0.78 \times 0.00 + 1.13 \times 0.489 + 2.12 \times 0.00] / 0.489 = 1.13 in.$ $V100-360 = 1.13 \times 0.489/12 = 0.046 \text{ ac-ft} = 2003.76 \text{ cf.}$

EVOCES DECIDITATION DEAK DISCUADOR

EXISTING PEAK DISCHARGE

 $Q100 = 1.56 \times 0.00 + 2.28 \times 0.00 + 3.14 \times 0.489 + 4.70 \times 0.00 = 1.54 \text{ cfs}$

PROPOSED EXCESS PRECIPITATION

Weighted E = $[0.53 \times 0.00 + 0.78 \times 0.00 + 1.13 \times 0.019 + 2.12 \times 0.470] / 0.489 = 2.08 in.$ $V100-360 = 2.08 \times 0.489/12 = 0.084 \text{ ac-ft} = 3659.0 \text{ cf.}$

V100-10days = 0.084+0.489(3.95-2.35)/12=0.149 ac-ft = 6490.4 cf.

PROPOSED PEAK DISCHARGE

 $Q100 = 1.56 \times 0.00 + 2.28 \times 0.00 + 3.14 \times 0.019 + 4.70 \times 0.470 = 2.27 \text{ cfs}$ **INCREASE**

Q100 = 2.27 - 1.54 = 0.73 cfs

V100-360 = 3659.0 - 2003.7= 1655.3 cf

Required Retention pond volume = V100-10days = 6490 CU. FT. Provided Retention pond volume = 7381 CU. FT.

Freeboard = 3 in.

GENERAL NOTES:

- 1. NO PERIMETER BOUNDARY CORNERS HAVE BEEN FIELD ESTABLISHED PER THIS SURVEY OF THE SUBJECT PROPERTY.
- 2. NO SEARCH HAS BEEN MADE FOR EASEMENTS OF RECORD OTHER THAN SHOWN
- 3. BUILDING ENTRANCE ELEVATION SHOULD BE AT LEAST 2 FEET HIGHER THAN THE HIGHEST GROUND ELEVATION AROUND THE BUILDING
- 4. NEW CONTOURS DENOTE TOP OF EXISTING GRADED AREA AS INDICATED.

EROSION CONTROL NOTES:

THE CONTRACTOR SHALL BE HELD RESPONSIBLE FOR MANAGEMENT OF STORM RUNOFF DURING CONSTRUCTION: HE SHALL ENSURE THAT THE FOLLOWING MEASURES ARE TAKEN:

- 1. ADJACENT PROPERTY SHALL BE PROTECTED AT ALL TIMES BY CONSTRUCTION OF BERMS, DIKES, SWALES, PONDS, AND OTHER TEMPORARY GRADING AS REQUIRED TO PREVENT STORM RUNOFF FROM LEAVING THE SUBJECT SITE AND ENTERING ADJACENT PROPERTIES.
- 2. INSTALL TEMPORARY SILT FENCE AT LOW POINT AROUND THE PROPERTY DURING CONSTRUCTION.
- 3. ADJACENT PUBLIC RIGHT-OF-WAYS SHALL BE PROTECTED AT ALL TIMES FROM STORM WATER RUNOFF FROM THE SUBJECT SITE. NO SEDIMENT BEARING WATER SHALL BE PERMITTED TO ENTER PUBLIC STREET RIGHT-OF-WAYS.
- 4. THE CONTRACTOR SHALL IMMEDIATELY AND THOROUGHLY REMOVE ANY AND ALL SEDIMENT FROM PUBLIC STREETS THAT HAS BEEN ERODED FROM THE SUBJECT SITE AND DEPOSITED THEREON.

CONSTRUCTION NOTES:

SWALE DESIGN

 $K_u = 0.56$

Q=2.88 cfs

 $K_u = 0.56$

 $S_x = 23.8\%$

Q=3.78 cfs

 $S_L=2\%$

T=1'-7"

S_L=2% S_x=5% T=4'-11"

 $Q100 = 4.70 \times 0.259 = 1.22 \text{ cfs}$

SWALE CAPACITY (Section C)

 $Q=2(K_u/n)(S_x)^{1.67}(S_L)^{0.5}(T)^{2.6}$

n=0.013 (Concrete Lining)

 $Q=(K_u/n)(S_x)^{1.67}(S_L)^{0.5}(T)^{2.67}$

n=0.013 (Concrete Lining)

SWALE CAPACITY (Critical Section D)

DRAINAGE AREA= 11280 SQ FT. = 0.259 ACRE

13'-4" (NTS)

SECTION D: DUMPSTER PAD

SCALE: 1" = 2' 3' 4' 5

- 1. TWO (2) WORKING DAYS PRIOR TO ANY EXCAVATION, CONTRACTOR MUST CONTACT LINE LOCATING SERVICES AT 260-1990 FOR THE ACTUAL FIELD LOCATION OF THE EXISTING SURFACE OF SUB-SURFACE UTILITIES.
- 2. PRIOR TO CONSTRUCTION, THE CONTRACTOR SHALL EXCAVATE AND VERIFY THE HORIZONTAL AND VERTICAL LOCATION(S) OF ALL POTENTIAL OBSTRUCTIONS; SHOULD A CONFLICT EXIST, THE CONTRACTOR SHALL NOTIFY THE ENGINEER SO THAT THE CONFLICT CAN BE RESOLVED WITH A MINIMUM OF
- 3. ALL WORK ON THIS PROJECT SHALL BE PERFORMED IN ACCORDANCE WITH ALL APPLICABLE, STATE, AND LOCAL LAWS, RULES AND REGULATIONS CONCERNING CONSTRUCTION SAFETY AND HEALTH
- 4. ALL CONSTRUCTION WITHIN PUBLIC STREET RIGHT-OF-WAY(S) SHALL BE PERFORMED IN ACCORDANCE WITH APPLICABLE CITY OF ALBUQUERQUE/ BERNALILLO COUNTY STANDARDS AND PROCEDURES.
- 5. ADJUST ALL CLEAN OUT RIMS, MANHOLE COVERS, AND VALVE AND METER
- BOXES TO FINISHED GRADE. 6. CONTRACTOR SHALL NOTIFY ENGINEER IF EXISTING GROUND CONDITIONS VARY
- FROM THOSE SHOWN ON PLANS. 7. THE CONTRACTOR SHALL GRADE ALL AREAS TO POSITIVELY DRAIN AWAY FROM
- **BUILDINGS** 8. IT SHALL BE THE CONTRACTOR'S RESPONSIBILITY TO DEWATER AND STABILIZE
- ANY SOFT SOILS AS NEEDED TO REACH OPTIMUM SOIL CONDITIONS. 9. ALL DISTURBED AREAS SHALL BE SODDED. CONTRACTOR SHALL BE
- RESPONSIBLE UNTIL GROWTH IS ESTABLISHED. 10. THE EARTHWORK CONTRACTOR IS ULTIMATELY RESPONSIBLE TO IMPORT OR EXPORT MATERIAL AS NECESSARY TO ACHIEVE THE GRADES SHOWN ON THE
- CIVIL ENGINEER'S DOCUMENTS. 11. ANY FILL MATERIAL SHALL BE PLACED IN LOOSE LIFTS NOT TO EXCEED 6" AND SHALL BE COMPACTED TO 95% STANDARD PROCTOR DENSITY.
- 12. IT IS RECOMMENDED TO HAVE A GEOTECHNICAL INVESTIGATION TO DETERMINE THE SOIL CLASSIFICATION FOR THE POND, PERMEBILITY TEST OF EXSITING SOILS AND DETERMINE IF THER IS A NEED FOR LINING (USUALLY FAT CLAYS) AND COMPACTION REQUIREMENTS TO 95% OF THE PROCTORS.

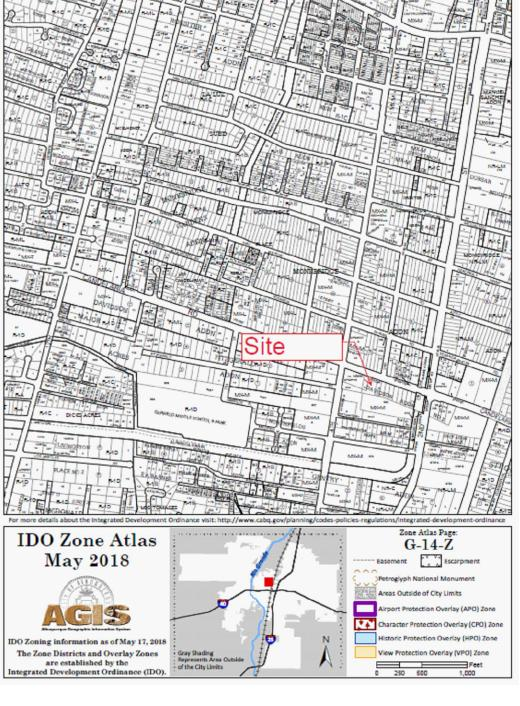
SECTION C: SWALE SECTION

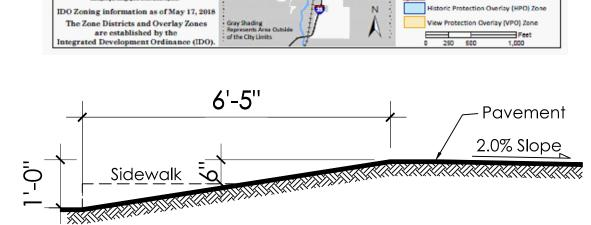
_4'-11" (NTS)

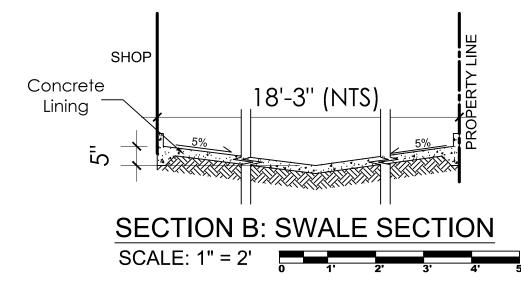
Concrete

LEGEND:

----4968----







.4897 AC

BENCH MARK REFERENCE: NAVD 88

DRAINAGE COMMENTS:

NORTHING

1499000.4510

1498820.4240'

1498802.5070'

N.W., ALBUQUERQUE, BERNALILLO COUNTY, NEW MEXICO.

POINT NUMBER

40009

40011

PARKING LOT.

UPC 101406039509640822.

EASTING

1522739.0090

1522758.7930'

1522804 1010'

AS SHOWN IN THE VICINITY MAP HEREON, THE SUBJECT SITE IS LOCATED AT

THE SOUTHWEST CORNER OF CANDELARIA ROAD. N.W. AND 4TH STREET.

THE SUBJECT SITE IS PRESENTLY AN UNDEVELOPED PROPERTY; THE

PROPOSED PLN AS SHOWN HEREON IS TO CONSTRUCT A 2900 SQ. FT.

OFFICE BUILDING AND A 4000 SQ. FT. SHOP BUILDING IN ADDITION TO THE

THE SUBJECT SITE, 1) DOES NOT LIE WITHIN A DESIGNATED FLOODPLAIN,

(RE: F.E.M.A. FIRM PANEL 35001C0342G, EFFECTIVE SEPTEMBER 26, 2008), 2)

DOES NOT ACCEPT OFFSITE FLOWS FROM ADJACENT PROPERTIES, 3) DOES

NOT CONTRIBUTE OFFSITE FLOW TO ADJACENT PROPERTIES, 4) WILL

DRAINAGE CALCULATIONS ARE PER SECTION 22.2, HYDROLOGY OF THE

DEVELOPMENT PROCESS MANUAL, VOLUME 2, DESIGN CRITERIA FOR THE

PROVIDE A RETENTION POND FOR THE "FIRST FLUSH" STORM VOLUME.

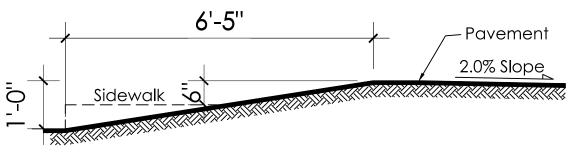
CITY OF ALBUQUERQUE, BERNALILLO COUNTY, NEW MEXICO.

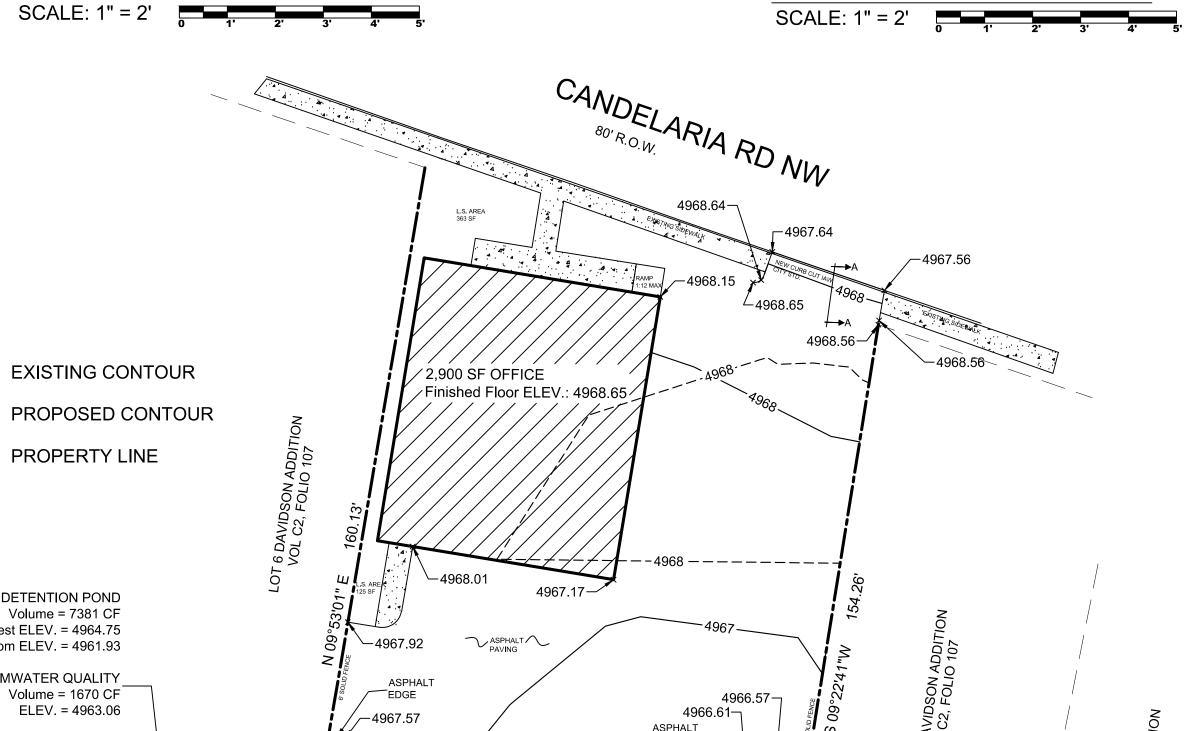
POINT ELEVATION

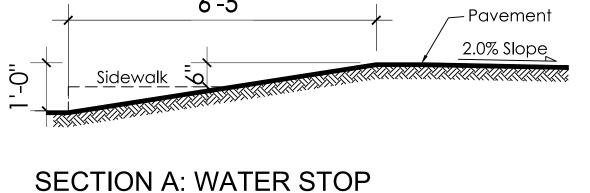
4968.305'

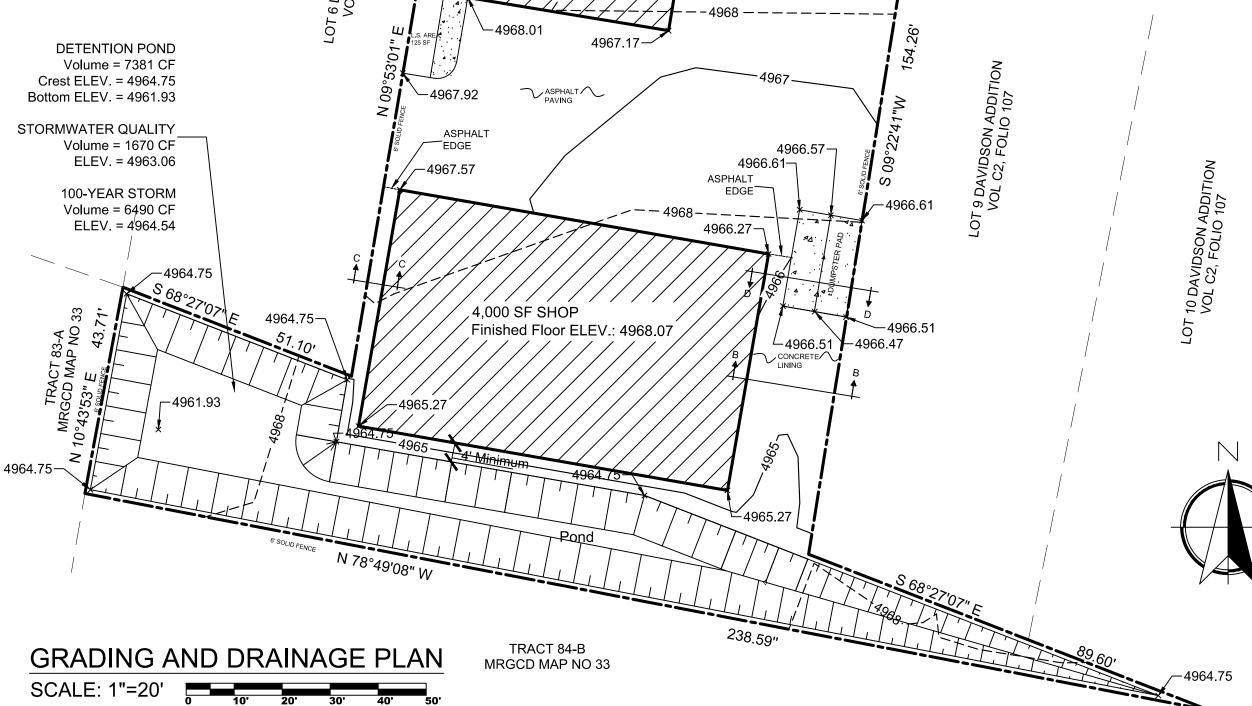
4967.886'

4968.349'









LEGAL DESCRIPTION: LT 7-A PLAT OF LOT 7-A DAVIDSON ADDITION NO. 2CONT **PROJECT NAME:**

304 Candelaria Rd.

PROJECT ADDRESS:

Albuquerque, NM 87107




8100 Wyoming Blvd. NE, STE M4. Albuquerque, NM 87113 Phone: (505) 385-8930 www.AMITengineering.com

	DATE	REVISION

DWG TITLE:

GRADING AND DRAINAGE PLAN

SEAL & SIGNATURE:



02/04/2020

DR-100

DOB BSCAN:

