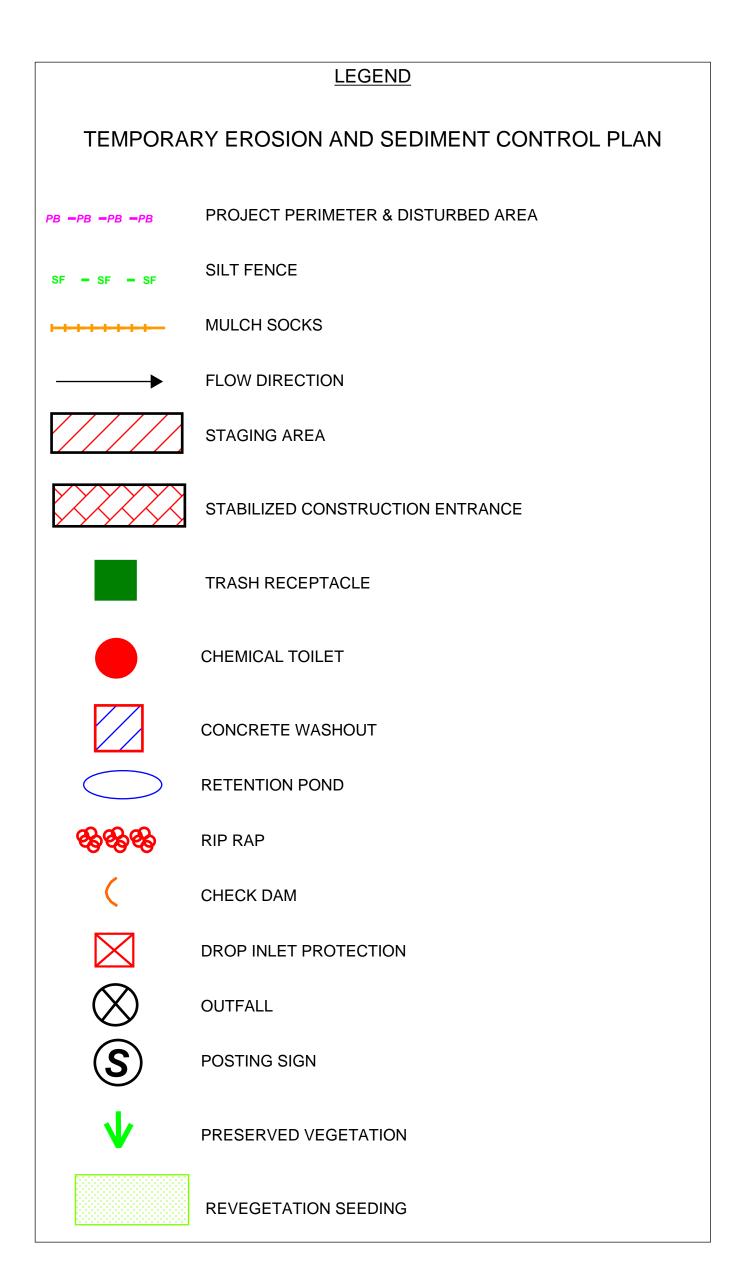



SITE WILL HAVE A SILT FENCE PERIMETER WITH HYDROSEEDING AND TACKIFIER





RECEIVING WATERS: UNNAMED EPHEMERAL STREAM TO EL CAMINO POND

CRITICAL HABITAT: CRITERION "A"; NO CRITICAL HABITATS WITHIN SITE

GPS LOCATION: **35.1899**, **-106.5493** 



11/16/2020

**CPESC Stamp** 

#### **GLENDALE LOTS**

PROJECT TITLE

## ALBUQUERQUE, BERNALILLO COUNTY, NM

CITY, COUNTY, STATE

11/16/2020

C. DURKIN

DRAWN BY



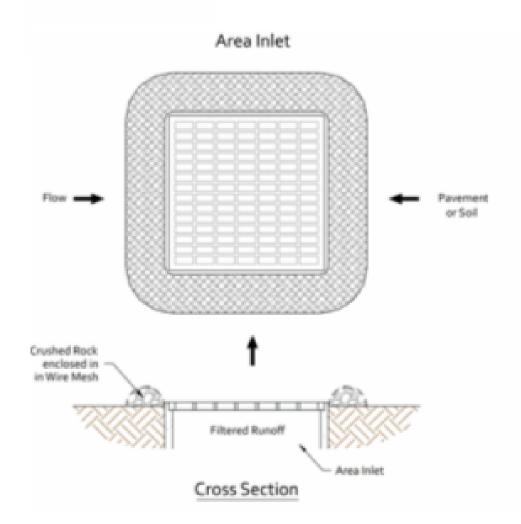
### **INLET PROTECTION**











### **BMP Objectives**

- Sediment Control
- Sheet Flow Runoff Control

### SILT FENCE



### **BMP Objectives**

- Sediment Control
- Sheet Flow Runoff Control
- Wind Erosion Control

#### SEDIMENT TRACK OUT CONTROL



# **BMP Objectives**

Sediment Control


### MULCH SOCK/STRAW WATTLE



# **BMP Objectives**

- Sediment Control
- Reduce Runoff Velocity
- Inlet Protection

### BERMS AND SWALES



## **BMP Objectives**

- Runoff Control
- Run-on Diversion

#### **EROSION CONTOL NOTES** ESC Plan Standard Notes (2020-06-03)

- 1.All Erosion and Sediment Control (ESC) work on these plans, except as otherwise stated or provided hereon shall be permitted, constructed, inspected, and maintained in accordance with:
- a. The City Ordinance § 14-5-2-11, the ESC Ordinance,
- b.The EPA's 2017 Construction General Permit (CGP), and
- c.The City Of Albuquerque Construction BMP Manual.
- 2.All BMP's must be installed prior to beginning any earth moving activities except as specified hereon in the Phasing Plan. Construction of earthen BMP's such as sediment traps, sediment basins, and diversion berms shall be completed and inspected prior to any other construction or earthwork. Self-inspection is required after installation of the BMPs and prior to beginning construction.
- 3.Self-inspections At a minimum a routine compliance self-inspection is required to review the project for compliance with the Construction General Permit once every 14 days and after any precipitation event of 1/4 inch or greater until the site construction has been completed and the site determined as stabilized by the city. Reports of these inspections shall be kept by the person or entity authorized to direct the construction activities on the site.
- 4.BMPs shall be inspected and maintained until all disturbed areas are stabilized in accordance with the Final Stabilization Criteria (CGP 2.2.14.b). Generally, all disturbed areas, other than structures, must have uniform perennial vegetation that provides 70 percent or more of the cover provided by native vegetation or seed the disturbed area and provide non-vegetative mulch that provides cover for at least three years without active maintenance. Final stabilization must be documented on prior to removal of BMPs and discontinuation of inspections.

RECEIVING WATERS: UNNAMED EPHEMERAL STREAM TO EL CAMINO POND

CRITICAL HABITAT: CRITERION "A"; NO CRITICAL HABITATS WITHIN SITE

GPS LOCATION: **35.1899**, **-106.5493** 



**CPESC Stamp** 

**GLENDALE LOTS** 

**PROJECT TITLE** 

ALBUQUERQUE, BERNALILLO COUNTY, NM

CITY, COUNTY, STATE

C. DURKIN

11/16/2020

DRAWN BY

