
CITY OF ALBUQUERQUE

Planning Department
Brennon Williams, Director



January 24, 2020

Morey Walker, P.E. Walker Engineering 905 Camino Sierra Vista Santa Fe, NM 87505

RE: Blake's Lotaburger #64

1801 Juan Tabo Blvd. NE Permanent C.O. – Accepted

Engineer's Certification Date: 01/03/20

Engineer's Stamp Date: 05/09/19

Hydrology File: H21D012

PO Box 1293 Dear Mr. Walker:

Based on the Certification received 01/22/20 and site visit on 01/24/20, this certification is

approved in support of Permanent Release of Occupancy by Hydrology.

Albuquerque

If you have any questions, please contact me at 924-3995 or rbrissette@cabq.gov.

NM 87103 Sincerely, Renée C. Brisselle

www.cabq.gov Renée C. Brissette, P.E. CFM

Senior Engineer, Hydrology

Planning Department



City of Albuquerque

Planning Department Development & Building Services Division

DRAINAGE AND TRANSPORTATION INFORMATION SHEET (REV 11/2018)

Project Title:	Building P	Permit #:_BP-2019-15530 Hydrology File #:
DRB#:	EPC#:	Work Order#:
Legal Description:		
City Address:		
		~
		Contact:
Address:		
Phone#:	Fax#:	E-mail:
Owner:		Contact:
Address:		
		E-mail:
TYPE OF SURMITTAL: PLA	Γ(#OFLOTS)	RESIDENCE DRB SITE ADMIN SITE
IS THIS A RESUBMITTAL?:		 -
DEPARTMENT: TRAFFIC/ T	RANSPORTATION _	HYDROLOGY/ DRAINAGE
Check all that Apply:		
TANDE OF GANDANIES		TYPE OF APPROVAL/ACCEPTANCE SOUGHT:
TYPE OF SUBMITTAL:		BUILDING PERMIT APPROVAL
ENGINEER/ARCHITECT CERTIFICATION		CERTIFICATE OF OCCUPANCY
PAD CERTIFICATION		PRELIMINARY PLAT APPROVAL
CONCEPTUAL G & D PLAN		SITE PLAN FOR SUB'D APPROVAL
GRADING PLAN		SITE PLAN FOR BLDG. PERMIT APPROVAL
DRAINAGE MASTER PLAN		FINAL PLAT APPROVAL
DRAINAGE REPORT		SIA/ RELEASE OF FINANCIAL GUARANTEE
FLOODPLAIN DEVELOPMENT PERMIT APPLIC		FOUNDATION PERMIT APPROVAL
ELEVATION CERTIFICATE		GRADING PERMIT APPROVAL
CLOMR/LOMR		SO-19 APPROVAL
TRAFFIC CIRCULATION LAYOUT (TCL)		PAVING PERMIT APPROVAL
TRAFFIC IMPACT STUDY (TIS)		GRADING/ PAD CERTIFICATION
OTHER (SPECIFY)		WORK ORDER APPROVAL
PRE-DESIGN MEETING?		CLOMR/LOMR
		FLOODPLAIN DEVELOPMENT PERMIT
		OTHER (SPECIFY)
DATE GUDAUTTED	D	

COA STAFF: ELECTRONIC SUBMITTAL RECEIVED:____

FEE PAID:

Morey Walker & Associates Engineering, Inc.

905 Camino Sierra Vista Santa Fe, NM 87505 (505) 820-7990

JANUARY 3, 2020

REF: BLAKE LOTTA BURGER #64 1801 JUAN TABO BLVD. NE

DRAINAGE CERTIFICATION WITH SURVEY WORK BY PROFESSIONAL SURVEYOR

I, MOREY WALKER, NMPE 12105, OF THE FIRM MOREY WALKER & ASSOCIATES ENGINEERING INC., HEREBY CERTIFY THAT THIS PROJECT HAS BEEN GRADED AND WILL DRAIN IN SUBSTANTIAL COMPLIANCE WITH AND IN ACCORDANCE WITH THE DESIGN INTENT OF THE APPROVED PLAN DATED 05/09/19. THE RECORD INFORMATION EDITED ONTO THE ORIGINAL DESIGN DOCUMENT HAS BEEN OBTAINED BY ANDREW MEDINA NMPS 12649 OF THE FIRM SANDIA LAND SURVEYING LLC. I FURTHER CERTIFY THAT I HAVE PERSONALLY VISITED THE PROJECT SITE ON JANUARY 1, 2019 AND HAVE DETERMINED BY VISUAL INSPECTION THAT THE SURVEY DATA PROVDED IS REPRESENTATIVE OF THE ACTUAL SITE CONDITIONS AND IS TRUE AND CORRECT TO THE BEST OF MY KNOWLEDGE AND BELIEF. THIS CERTIFICATION IS SUBMITTED IN SUPPORT OF A REQUEST FOR CERTIFCATE OF OCCUPANCY.

THE RECORD INFORMATION PRESENTED HEREON IS NOT NECESSARILY COMPLETE AND INTENTED ONLY TO VERIFY SUBSTANTIAL COMPLIANCE OF THE GRADING AND DRAINAGE ASPECTS OF THIS PROJECT. THOSE RELYING ON THE RECORD DOCUMENT ARE ADVISE TO OBATIN INDEPENDENT VERIFICATION OF ITS ACCURACY BEFORE USING IT FOR ANY OTHER PURPOSE.

411/1/AAA

Morey Walker, PK

1/3/20 Date PROFESSIONAL

STAKING NOTE

INFORMATION SHOWN IS FOR GRADING AND DRAINAGE ONLY AND IS NOT TO BE USED FOR STAKING PURPOSES. SEE SITE PLAN FOR ACTUAL LOCATION OF IMPROVEMENTS.

TOPOGRAPHY NOTE

ALL EXISTING TOPOGRAPHIC SURVEY DATA SHOWN ON THESE PLANS HAS BEEN OBTAINED AND CERTIFIED BY OTHERS. WALKER ENGINEERING HAS UNDERTAKEN NO FIELD VERIFICATION OF THIS TOPOGRAPHY INFORMATION, AND MAKES NO REPRESENTATION PERTAINING THERETO, AND ASSUMES NO RESPONSIBILITY OR LIABILITY THEREFOR OF THIS TOPOGRAPHY, WALKER ENGINEERING RESPONSIBILITY IS LIMITED TO THE ENGINEERING ANALYSIS THAT UTILIZES THE TOPOGRAPHY SURVEY.

LEGAL DESCRIPTION

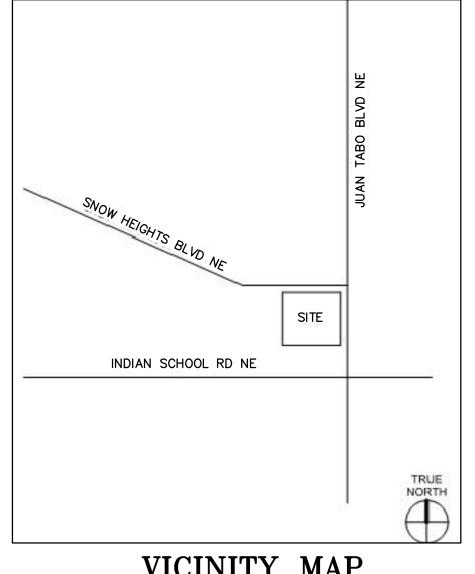
LOT 1-A, BLOCK 96 SNOW HEIGHTS ALBUQUERQUE, BERNALILLO COUNTY, NEW MEXICO, ACCORDING TO REPLAT OF BLOCKS 94 AND 95 THE NORTHEASTERLY PORTIONS OF BLOCK 96 AND THE EASTERLY PORTIONS OF BLOCKS 89,91,92 AND 93 OF SNOW HEIGHTS FILED: AUGUST 26, 1958, VOLUME C4, FOLIO 17

SNOWHEIGHTS BOULEVARD N.E.

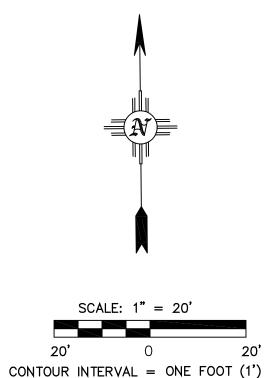
Ĺ______

FLOOD PLAIN NOTE

FIRM MAP: 35001C0357H EFFECTIVE DATE:8/16/2012 ZONE X



VICINITY MAP



Walker Engineering Morey Walker & Associates Engineering, Inc.

Walker Engineering

905 Camino Sierra Vista Santa Fe, NM 87505

505-820-7990 FAX 505-820-3539 E-MAIL civil@walkerengineering.net

> 905 Camino Sierra Vista Santa Fe, NM 87505 (505) 820-7990

JANUARY 3, 2020

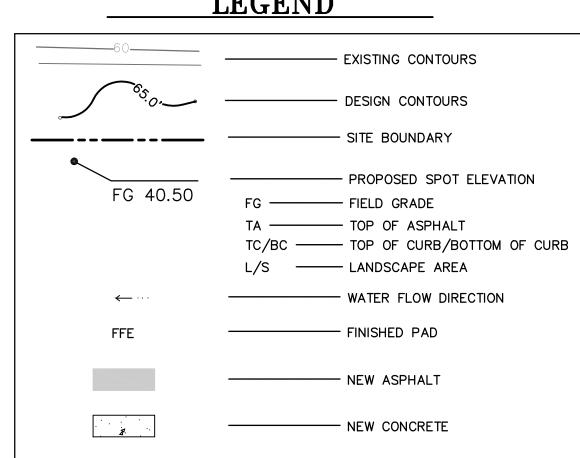
REF: BLAKE LOTTA BURGER #64 1801 JUAN TABO BLVD. NE


> DRAINAGE CERTIFICATION WITH SURVEY WORK BY PROFESSIONAL SURVEYOR

I, MOREY WALKER, NMPE 12105, OF THE FIRM MOREY WALKER & ASSOCIATES ENGINEERING INC., HEREBY CERTIFY THAT THIS PROJECT HAS BEEN GRADED AND WILL DRAIN IN SUBSTANTIAL COMPLIANCE WITH AND IN ACCORDANCE WITH THE DESIGN INTENT OF THE APPROVED PLAN DATED 05/09/19. THE RECORD INFORMATION EDITED ONTO THE ORIGINAL DESIGN DOCUMENT HAS BEEN OBTAINED BY ANDREW MEDINA NMPS 12649 OF THE FIRM SANDIA LAND SURVEYING LLC. I FURTHER CERTIFY THAT I HAVE PERSONALLY VISITED THE PROJECT SITE ON JANUARY 1, 2019 AND HAVE DETERMINED BY VISUAL INSPECTION THAT THE SURVEY DATA PROVDED IS REPRESENTATIVE OF THE ACTUAL SITE CONDITIONS AND IS TRUE AND CORRECT TO THE BEST OF MY KNOWLEDGE AND BELIEF. THIS CERTIFICATION IS SUBMITTED IN SUPPORT OF A REQUEST FOR CERTIFCATE OF OCCUPANCY.

THE RECORD INFORMATION PRESENTED HEREON IS NOT NECESSARILY COMPLETE AND INTENTED ONLY TO VERIFY SUBSTANTIAL COMPLIANCE OF THE GRADING AND DRAINAGE ASPECTS OF THIS PROJECT. THOSE RELYING ON THE RECORD DOCUMENT ARE ADVISE TO OBATIN INDEPENDENT VERIFICATION OF ITS ACCURACY BEFORE USING IT FOR ANY OTHER PURPOSE.

Civil Engineering · Water Resources · Traffic Engineering





LEGEND

SSUED DESCRIPTION

PROJECT NO. FI**L**E NAME DRAWN BY Sheet Name GRADING AND DRAINAGE PLAN Sheet No. C1A

SHEET NO. _____ OF ____SHEETS



THIS RECORD DOCUMENT HAS BEEN PREPARED BASED ON THE BEST AVAILABLE INFORMATION AS PROVIDED BY OTHERS. WALKER