


RECEIVING WATERS: RIO GRANDE VIA ALBUQUERQUE MS4; TIER II AND IMPAIRED WATER

CRITICAL HABITAT: CRITERION "A"; NO CRITICAL HABITATS WITHIN PROJECT AREA

GPS LOCATION: **35.0797**, **-106.7418** 



#### 98th & BLUEWATER

PROJECT TITLE

#### ALBUQUERQUE, BERNALILLO COUNTY, NM

CITY, COUNTY, STATE

**REVISED 11/05/2019** 

C. DURKIN DRAWN BY

INSPECTIONS PLUS

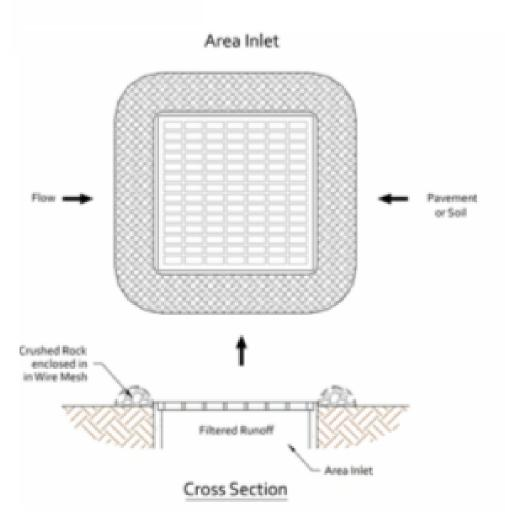
#### **INLET PROTECTION**











## **BMP Objectives**

- Sediment Control
- Sheet Flow Runoff Control

### SILT FENCE



# **BMP Objectives**

- Sediment Control
- Sheet Flow Runoff Control
- Wind Erosion Control

#### SEDIMENT TRACK OUT CONTROL



**BMP Objectives** 

Sediment Control


### MULCH SOCK/STRAW WATTLE



# **BMP Objectives**

- Sediment Control
- Reduce Runoff Velocity
- Inlet Protection

## BERMS AND SWALES



## **BMP Objectives**

- Runoff Control
- Run-on Diversion

#### **EROSION CONTOL NOTES**

- 1. All perimeter erosion and sediment control measures shall be installed prior to the execution of any grading work and shall be maintained for the duration of the project. failure to install and maintain erosion controls is a violation of the Federal Permit and is subject to fines.
- 2. All Erosion Controls and their installation shall meet manufacturer specification and comply with the current guidelines for Stormwater Management for Construction Activities.
- 3. Sediment collected behind sediment filters and Silt Fences shall be removed when sediment reaches 1/3 the height of the barrier.
- 4. Inspection of erosion and sediment controls and other protective measures are required once every 7 days from July 1st to October 31st and once every 7 days from November 1st to June 30th for discharge to tier and Sensitive Waters. Storm Events that produce 0.25' or more shall be inspected within 24 hours of the storm event.
- 5. Erosion and Sediment control measures shall be removed following construction or upon permanent stabilization of the disturbed/graded areas, whichever occurs last.
- 6. All disturbed areas that are not to be paved shall be reseeded unless otherwise noted.
- 7. The Contractor shall keep the site clean at all times and control dust resulting from earthwork operations. The Contractor shall not track mud or sediment from the site onto the public streets.

RECEIVING WATERS: RIO GRANDE VIA ALBUQUERQUE MS4; TIER II AND IMPAIRED WATER

RITICAL HABITAT: CRITERION "A"; NO CRITICAL HABITATS WITHIN PROJECT AREA

GPS LOCATION: **35.0797, -106.7418** 



REVISED 11/05/2019 CPESC Stamp 98th & BLUEWATER

PROJECT TITLE

ALBUQUERQUE, BERNALILLO COUNTY, NM

CITY, COUNTY, STATE

**REVISED 11/05/2019** 

C. DURKIN

DATE

DRAWN BY

