| LEGEND      |  |
|-------------|--|
|             | PROPERTY LINE  |
|             | EASEMENT LINE  |
|             | PROPOSED 4000 PSI CONCRETE PAVEMENT  |
|             | PROPOSED LANDSCAPE AREA  |
|             | PROPOSED ASPHALT PAVEMENT  |
|             | A.D.A. ROUTE - NOT TO EXCEED A RUNNING SLOPE<br>GREATER THAN 5% OR CROSS SLOPE GREATER<br>THAN 2%. |
|             | A.D.A. AREAS - NOT TO EXCEED A SLOPE GREATER THAN 2% IN ANY DIRECTION.                             |
|             | 5' x 5' ADA LANDING  |
| <b>♦</b> 22 | FLOW LINE LOCATION POINTS (AT PC AND ADA AREAS)  |
| SITE DATA   |  |

SHEDATA

PROPOSED LAND USE:

FAST FOOD RESTAURANT

LOT AREA: 32,745.99 SF **BULDING AREA:** 2,550.37 SF 21,237.51 SF ASPHALT AREA: CONCRETE AREA: 4,057.93 SF LANDSCAPED AREA: 4,900.18 SF PARKING REQUIRED: 14 SPACES

PARKING PROVIDED: 14 PERPENDICULAR PARKING SPACES 18 DIAGONAL PARKING SPACES

HC PARKING REQUIRED: 2 SPACES

1 REGULAR ADA PARKING SPACE, 1 VAN HC PARKING PROVIDED: ACCESSIBLE PARKING SPACE

BICYCLE PARKING REQUIRED: BICYCLE PARKING PROVIDED: MOTORCYCLE PARKING REQUIRED: 1

MOTORCYCLE PARKING PROVIDED: 2

## LEGAL DESCRIPTION (PER TITLE DOCS.)

TRACT LETTERED "C-1" IN BLOCK NUMBERED ONE HUNDRED TWENTY-FIVE (125) OF PRINCESS JEANNE PARK ADDITION, AS THE SAME IS SHOWN AND DESIGNATED ON THE PLAT ENTITLED, "A REPLAT OF TRACTS "A" & "B", BLOCK 125 OF PRINCESS JEANNE PARK ADDITION, NOW COMPRISING TRACTS "A-1", "B-1" & "C-1" WITHIN SEC. 22, T. 10 N., R. 4 E., N.M.P.M., ALBUQUERQUE, NEW MEXICO", FILED IN THE OFFICE OF THE COUNTY CLERK OF BERNALILLO COUNTY, NEW MEXICO ON JULY 25, 1985 IN PLAT BOOK C27, PAGE 182.

TOGETHER WITH NON-EXCLUSIVE RIGHTS OF EASEMENT FOR INGRESS AND EGRESS FROM THE LAND ACROSS THE THIRTY (30') FOOT ACCESS EASEMENT AND THE FORTY-THREE (43') FOOT ACCESS EASEMENT, AS SET FORTH ON THE PLAT RECORDED JULY 25, 1985 IN PLAT BOOK C27, PAGE 182, RECORDS OF BERNALILLO COUNTY, NEW MEXICO, TO THE EXTENT OF AND ONLY FOR THE DURATION AS PROVIDED FOR THEREIN.

TOGETHER WITH RIGHTS FOR THE PRIVATE SEWER LINE AS SET FORTH IN THE GRANT OF SEWER EASEMENT, EASEMENT FOR SEWER SERVICE EXTENSION RECORDED JANUARY 17, 1986 IN BOOK MISC. 312-A, PAGE 869 AS DOCUMENT NO. 86-5119, RECORDS OF BERNALILLO COUNTY, NEW MEXICO, TO THE EXTENT OR AND ONLY FOR THE DURATION AS PROVIDED FOR THEREIN.

## **KEYED NOTES**

1 CURB AND GUTTER (TYP.) 2 CONCRETE WALKWAY 3 EXTERIOR DOOR

4 ADA RAMP W/ TRUNCATED DOMES SEE COA DETAIL 2446, SHEET C702

5 GAS METER

6 STACKING LANE OUTLINE

7 SPEAKERS AND MENU BOARDS (SEE ARCHITECTURAL PLANS FOR EXACT LOCATIONS)

8 CURB TRANSITION TO 0" CURB HEIGHT AT ALL LOCATIONS WHERE CURBS MEET WALKWAY

9 14.5' x 25' CONCRETE ACCESS PAD

SINGLE 6 YARD DUMPSTER ENCLOSURE PER CoABQ STANDARDS. SEE ARCHITECTURAL PLANS FOR DETAIL.

11 5' WIDE SIDEWALK

12 5' WIDE SIDEWALK TIED TO EXISTING SIDEWALK

13 5' WIDE PAINTED CROSSWALK. SEE SHEET C700 14 POTENTIAL STACKED CARS IN STACKING LANES

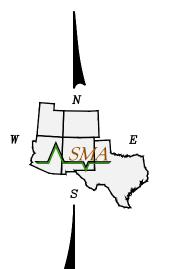
15 DOUBLE SIDED CURB AND GUTTER

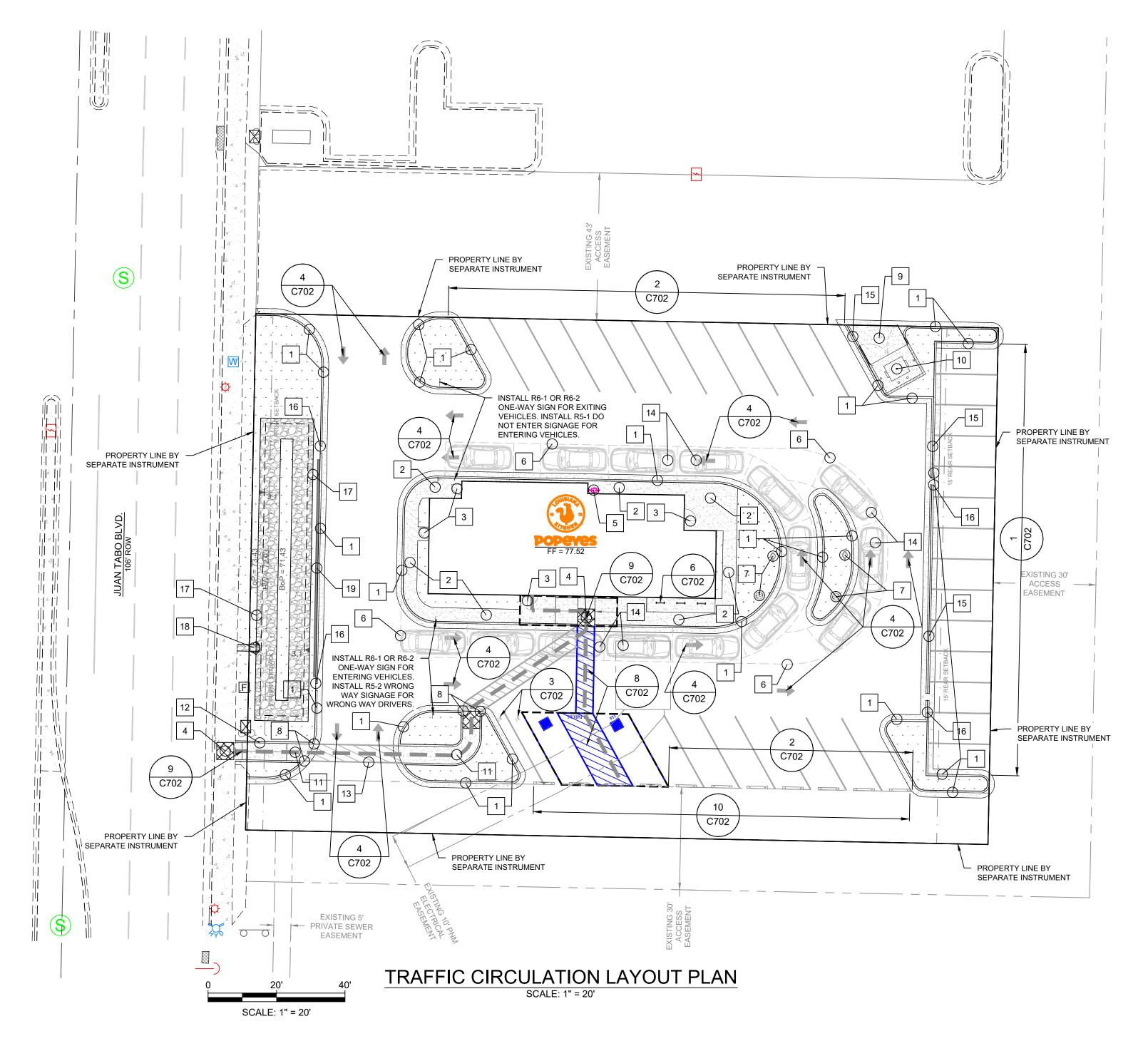
16 2' WIDE CURB CUT


| 17 | PROPOSED STORMWATER QUALITY POND

18 BROAD CRESTED WEIR


19 RETAINING WALL







- 840 . NEW



September 2024

Scale: Horiz: AS SHOWN

Vert:

Project No: 9432731

NOTE: THESE DRAWINGS ARE TO BE USED TO ACQUIRE PERMITS FROM JURISDICTIONAL GOVERNMENTAL AGENCIES AND ARE NOT TO BE RELIED UPON FOR PROJECT BIDDING PURPOSES OR FOR CONSTRUCTION UNTIL APPLICABLE CONSTRUCTION PERMITS ARE ISSUED.





New Mexico state law requires everyone involved in any excavation to provide a least two working days' notice to owners of underground facilities when a dig is planned. All facility owners are then required to mark the locations of any underground lines or take other appropriate measures to protect them.