# CITY OF ALBUQUERQUE



September 1, 2017

Jeff Wooten, PE Wooten Engineering 1368 Reynosa Loop SE Rio Rancho, NM 87124

Re: Nuestros Valores Charter High School 6800 Gonzales Rd. NW Request Permanent C.O. - Accepted Engineer's Stamp dated: 6-2-17 (L10D007) Certification dated: 8-24-17

Dear Mr. Wooten,

Based on the Certification received 8/24/2017, the site is acceptable for release of Certificate of Occupancy by Hydrology.

PO Box 1293

If you have any questions, you can contact me at 924-3986 or Totten Elliott at 924-3982.

Albuquerque

NM 87103

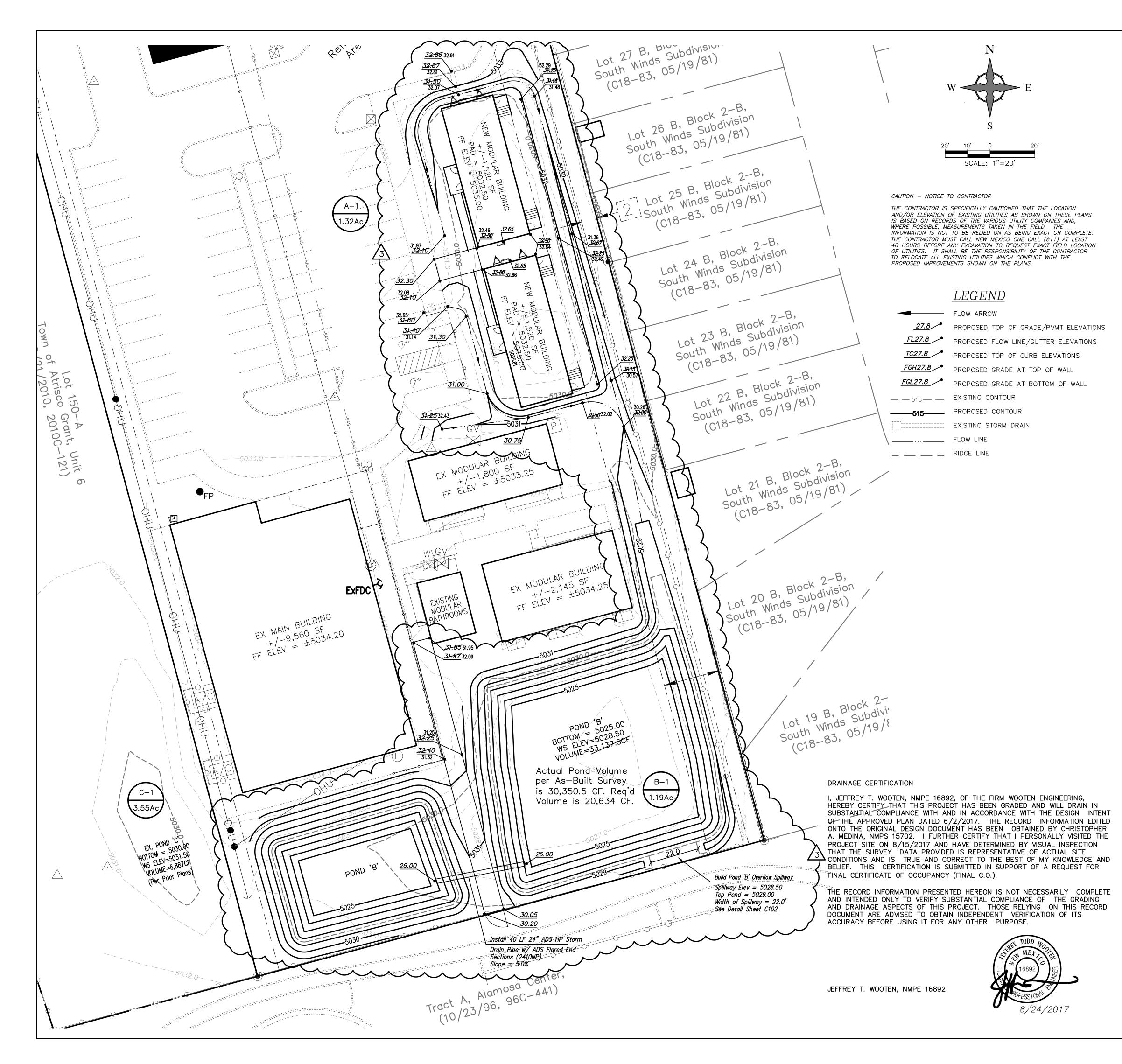
Sincerely, James DHught

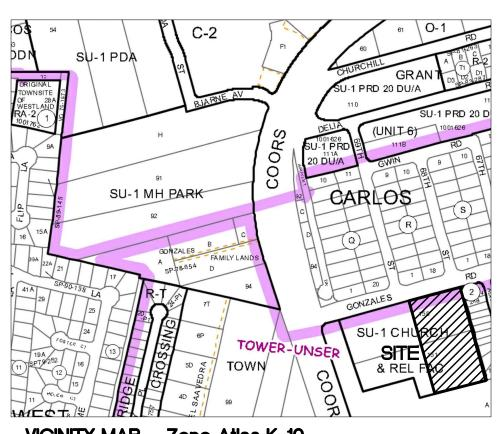
James D. Hughes, A.E. Principal Engineer, Planning Dept. Development Review Services

www.cabq.gov

TE/JH C: email,

Serna, Yvette; Fox, Debi; Tena, Victoria; Sandoval, Darlene M.

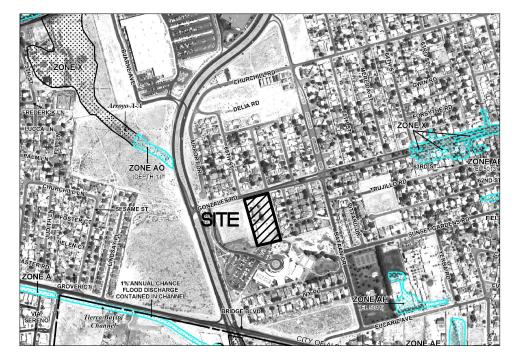




### VICINITY MAP Zone Atlas K-10

Legal Description: Lot 150-B, Town of Atrisco Grant, Unit 6 Benchmark -NAVD 88

ACS MONUMENT "11-K10" HAVING AN ELEVATION OF 5046.073.



#### FIRM MAP 35001C0143G

Per FIRM Map 35001C0143G, dated September 26, 2008, the site is not located in the 'Zone X Floodplain' and determined to be within the 0.2% chance Annual Floodplain area with depths of less than 1 foot.

#### GRADING NOTES

 EXCEPT AS PROVIDED HEREIN, GRADING SHALL BE PERFORMED AT THE ELEVATIONS AND IN ACCORDANCE WITH THE DETAILS SHOWN ON THIS PLAN.
 THE COST FOR REQUIRED CONSTRUCTION DUST AND EROSION CONTROL MEASURES SHALL BE INCIDENTAL TO THE PROJECT COST.

3. ALL WORK RELATIVE TO FOUNDATION CONSTRUCTION, SITE PREPARATION, AND PAVEMENT INSTALLATION, AS SHOWN ON THIS PLAN, SHALL BE CONSTRUCTED IN ACCORDANCE WITH THE "GEOTECHNICAL INVESTIGATION," AS PROVIDED BY THE ARCHITECT OR OWNER. ALL OTHER WORK SHALL, UNLESS OTHERWISE STATED OR PROVIDED FOR HEREON, BE CONSTRUCTED IN ACCORDANCE WITH THE PROJECT, (FIRST PRIORITY) SPECIFICATIONS, AND/OR THE CITY OF ALBUQUERQUE (COA) STANDARD SPECIFICATIONS FOR PUBLIC WORKS (SECOND PRIORITY).

4. EARTH SLOPES SHALL NOT EXCEED 3 HORIZONTAL TO 1 VERTICAL UNLESS SHOWN OTHERWISE.

5. IT IS THE INTENT OF THESE PLANS THAT THIS CONTRACTOR SHALL NOT PERFORM ANY WORK OUTSIDE OF THE PROPERTY BOUNDARIES EXCEPT AS REQUIRED BY THIS PLAN.

6. THE CONTRACTOR IS TO ENSURE THAT NO SOIL ERODES FROM THE SITE ONTO ADJACENT PROPERTY OR PUBLIC RIGHT-OF-WAY. THIS SHOULD BE ACHIEVED BY CONSTRUCTING TEMPORARY BERMS OR SILT FENCE AT THE PROPERTY LINES AND WETTING THE SOIL TO PROTECT IT FROM WIND EROSION.


7. A DISPOSAL SITE FOR ANY & ALL EXCESS EXCAVATION MATERIAL, AND UNSUITABLE MATERIAL AND/OR A BORROW SITE CONTAINING ACCEPTABLE FILL MATERIAL SHALL BE OBTAINED BY THE CONTRACTOR IN COMPLIANCE WITH APPLICABLE ENVIRONMENTAL REGULATIONS AND APPROVED BY THE OBSERVER. ALL COSTS INCURRED IN OBTAINING A DISPOSAL OR BORROW SITE AND HAUL TO OR FROM SHALL BE CONSIDERED INCIDENTAL TO THE PROJECT AND NO SEPARATE MEASUREMENT OR PAYMENT SHALL BE MADE.

8. PAVING AND ROADWAY GRADES SHALL BE +/- 0.05' FROM PLAN ELEVATIONS. PAD ELEVATION SHALL BE +/- 0.05' FROM BUILDING PLAN ELEVATION.

9. ALL PROPOSED CONTOURS AND SPOT ELEVATIONS REFLECT TOP OF PAVEMENT ELEVATIONS IN THE PARKING AREA AND MUST BE ADJUSTED FOR PAVEMENT, MEDIANS, AND ISLANDS.

10. VERIFY ALL ELEVATIONS SHOWN ON PLAN FROM BASIS OF ELEVATION CONTROL STATION (IF APPLICABLE) PRIOR TO BEGINNING CONSTRUCTION.

11. THE CONTRACTOR SHALL PROVIDE THE SWPPP DOCUMENT (IF NECESSARY) AND SHALL ABIDE BY ALL LOCAL, STATE, AND FEDERAL LAWS, RULES AND REGULATIONS WHICH APPLY TO THE CONSTRUCTION OF THESE IMPROVEMENTS, INCLUDING EPA REQUIREMENTS WITH RESPECT TO STORM WATER DISCHARGE.



Al chitect/ Engineer				
1	4/28/2017	Revisions per Architect		
2	5/25/2017	Revisions per City		
3	6/2/2017	New Bldg Locations		
MARK	DATE	DESCRIPTION		
REVISIO	DNS			
ISSUE		PERMIT		
PROJECT NO		2017008		
CAD DWG FILE				
DRAWN BY		JTW		
CHECKED BY		JTW		
DATE		4/12/2017		

### SITE GRADING PLAN

Nooten Engineering 1005 21st Street SE, Suite 13 Rio Rancho, N.M. 87124 Phone: (505) 980-3560

$\cap 1$	01
	UI



## City of Albuquerque

Planning Department Development & Building Services Division DRAINAGE AND TRANSPORTATION INFORMATION SHEET (REV 09/2015)

Project Title:	Building Permit #:	City Drainage #:	
DRB#: EPC#:		Work Order#:	
Legal Description:			
City Address:			
Engineering Firm:		Contact:	
Address:			
Phone#: Fax#:		E-mail:	
Owner:		Contact:	
Address:			
Phone#: Fax#:		_ E-mail:	
Architect:		Contact:	
Address:			
Phone#: Fax#:		E-mail:	
Other Contact:		Contact:	
Address:			
Phone#: Fax#:		E-mail:	
TRAFFIC/ TRANSPORTATION MS4/ EROSION & SEDIMENT CONTROL		BUILDING PERMIT APPROVAL CERTIFICATE OF OCCUPANCY	
TYPE OF SUBMITTAL:			
ENGINEER/ ARCHITECT CERTIFICATION		PRELIMINARY PLAT APPROVAL SITE PLAN FOR SUB'D APPROVAL	
	SITE PLAN FOR SUB D'AFFROVAL		
CONCEPTUAL G & D PLAN		FINAL PLAT APPROVAL	
GRADING PLAN			
DRAINAGE MASTER PLAN	FOUNDATIO	FOUNDATION PERMIT APPROVAL	
DRAINAGE REPORT	GRADING P	GRADING PERMIT APPROVAL	
CLOMR/LOMR	SO-19 APPR	SO-19 APPROVAL	
TRAFFIC CIRCUITATION LAVOUT (TOL)		PAVING PERMIT APPROVAL	
TRAFFIC CIRCULATION LAYOUT (TCL) TRAFFIC IMPACT STUDY (TIS)		GRADING/ PAD CERTIFICATION	
EROSION & SEDIMENT CONTROL PLAN (ESC)		WORK ORDER APPROVAL CLOMR/LOMR	
	CLOMR/LON	/IK	
OTHER (SPECIFY)	PRE-DESIGN	MEETING	
	OTHER (SPE	ECIFY)	
IS THIS A RESUBMITTAL?: Yes No			
DATE SUBMITTED:By: _			

COA STAFF: ELECTRONIC SUBMITTAL RECEIVED: \_\_\_\_