

City of Albuquerque

Planning Department

Development & Building Services Division

DRAINAGE AND TRANSPORTATION INFORMATION SHEET (REV 6/2018)

Hydrology File #:
Work Order#:
Contact: SHAWN BIAZAR
E-mail: AECLLC@AOL.COM
Contact:
E-mail:
DRB SITE ADMIN SITE
GE
ROVAL/ACCEPTANCE SOUGHT: G PERMIT APPROVAL ATE OF OCCUPANCY (ARY PLAT APPROVAL N FOR SUB'D APPROVAL N FOR BLDG. PERMIT APPROVAL AT APPROVAL CASE OF FINANCIAL GUARANTEE CION PERMIT APPROVAL PERMIT APPROVAL PERMIT APPROVAL PERMIT APPROVAL PERMIT APPROVAL OMR AIN DEVELOPMENT PERMIT PECIFY)
· ————————————————————————————————————

FEE PAID:____

RUNOFF CALCULATIONS FOR 100 YEAR/6 HOUR STORM BASIN AREA (SF) AREA (AC) AREA (MI²) ON-SITE 12,384.00 0.2843 E = EA(AA) + EB(AB) + EC(AC) + ED(AD)AA + AB + AC + ADV-360 = Weighted E (AA + AB + AC + AD)/12EA = 0.80EB = 1.08EC = 1.46ED = 2.64LAND TREATMENT DEVELOPED CONDITION AA = 0.00%AB = 20.00%AC = 20.00%AD = 60.00%DEVELOPED Weighted E = 2.09V360 (DEVELOPED) = 2,253.69 CFA = 2.20 CFS/ACB = 2.92 CFS/ACC = 3.73 CFS/ACD = 5.25 CFS/ACTOTAL QP = QPA AA + QPB AB + QPC AC + QPD ADQP (DEVELOPED) = 1.33 CFSLocation acre. See attached portion of Vicinity Map for exact location. **Existing Drainage Conditions** Hills Road and very small portion drains north and finally into the arroyo. Proposed Conditions and On-Site Drainage Management Plan portion to the north. There are no offsite runoff. Calculations Section, was used for runoff calculations. See this plan for runoff calculation.

GENERAL NOTES:

This site is located at 601 Winterwood PL SE, Albuquerque and contains 0.2843

The purpose of this drainage report is to present a grading and drainage solution

The site for the most part drains south to Winterwood place, SE (22' Private access, drainage, and utility easement), lot 8 and drains into existing concrete channel to the bottom of the arroyo. Small portion of the runoff drains to Four

The drainage pattern will remain the same as existing conditions. Most of the site drains to lot 8 into the drainage easement and finally drains to existing concrete channel on lot 8. the small portion still will drain into Four Hills Road and a

City of Albuquerque, Development Process Manuel, Section 22.2, Hydrology

X18.35

X18.03

LOT 8

X17.75

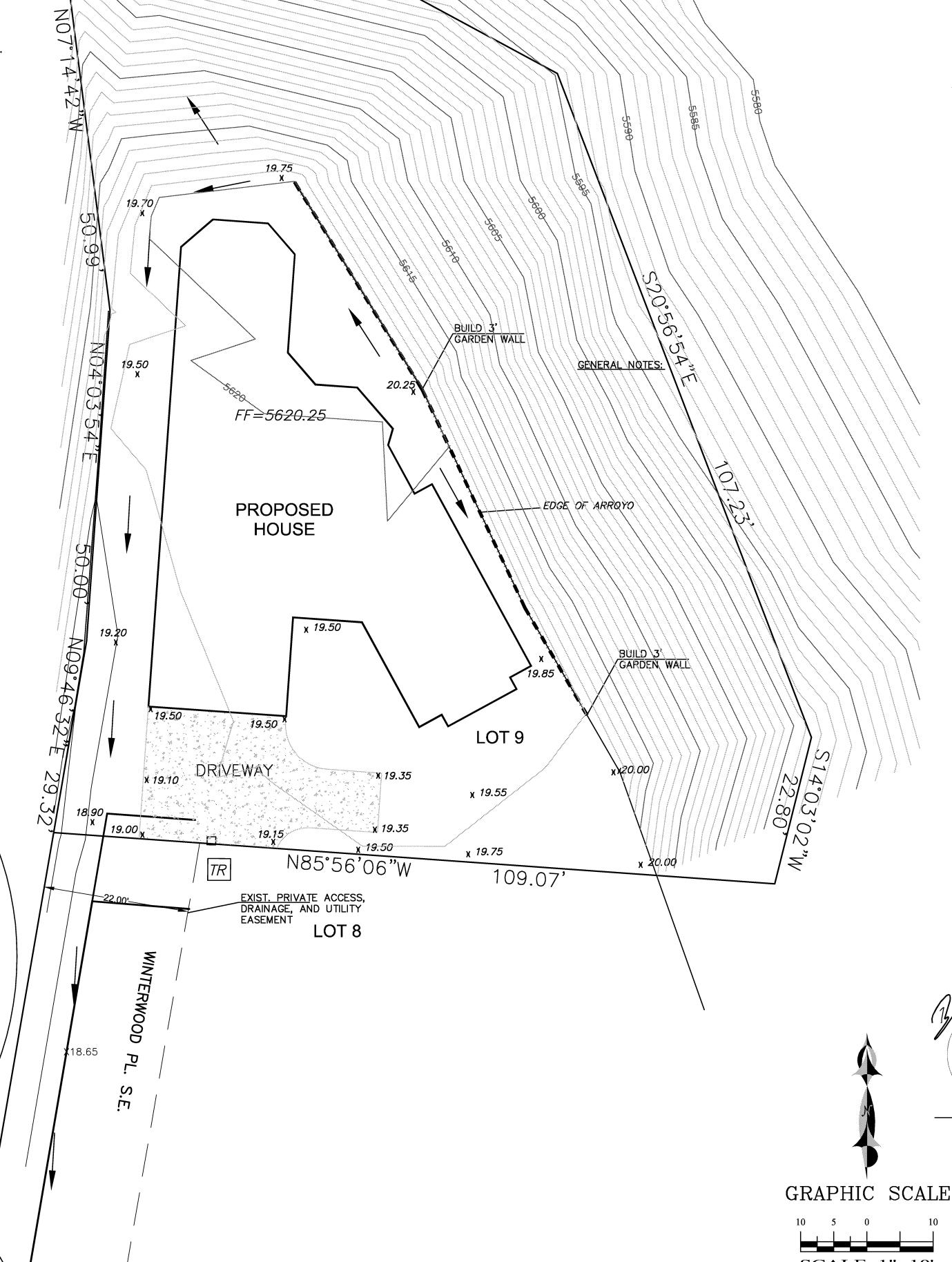
EXIST. CONC.

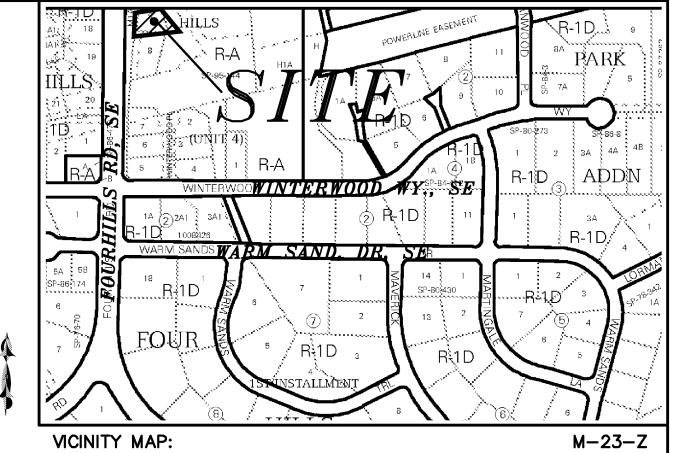
EE DRAINAGE CONTINUATION
O CONCRETE CHANNEL ON LOT 8

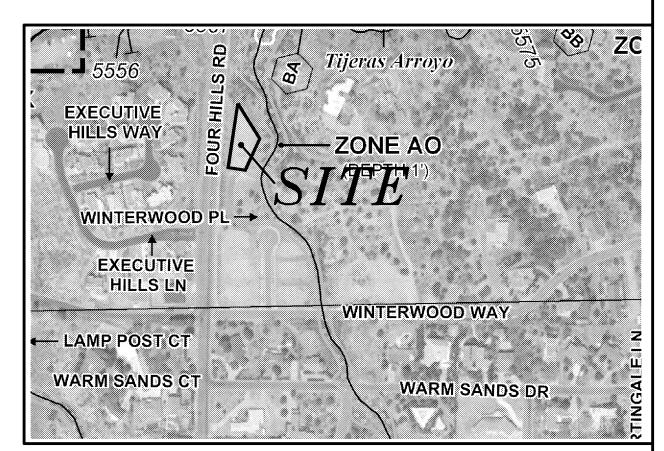
- 1: CONTOUR INTERVAL IS HALF (1.00) FOOT.
- 2: UTILITIES SHOWN HEREON ARE IN THEIR APPROXIMATE LOCATION BASED ONLY ON ABOVE GROUND EVIDENCE FOUND IN THE FIELD AND AS-BUILT INFORMATION PROVIDED BY THE CLIENT. UTILITIES SHOWN HEREON, WHETHER INDICATED AS ABANDONED OR NOT, SHALL BE VERIFIED BY OTHERS FOR EXACT LOCATION AND/ OR DEPTH PRIOR TO EXCAVATION OR DESIGN CON-

N04°03'54'

- 3: THIS IS <u>NOT</u> A BOUNDARY SURVEY, BEARINGS ARE ASSUMED, DISTANCES AND FOUND PROPERTY CORNERS ARE FOR <u>INFORMATIONAL</u> PURPOSES ONLY.
- 4: SLOPES ARE AT 3:1 MAXIMUM.
- 5: ELEVATIONS ARE BASED ON CITY OF ALBUQUERQUE CONTROL STATION CANDELARIA, HAVING AN ELEVATION OF 5090.846 FEET ABOVE SEA LEVEL.
- 6: ADD 5600 TO ALL PROPOSED SPOT ELEVATIONS.







FIRM MAP: EFFECTIVE DATE:

35001C0368G 09-26-2008

LEGAL DESCRIPTION:

LT 9 CORRECTED PLAT OF EXECUTIVE HILLS SUBDIVISION, UNIT 4, CONTAINING 0.2843 AC OR 12,384 SF

ADDRESS: 601 WINTERWOOD PL SE, ALBUQUERQUE

LEGEND BOUNDARY LINE EASEMENT LINE ----EXISTING SAS-----EXISTING SEWER EXISTING STORM DRAIN EXISTING CURB & GUTTER CHAIN LINK FENCE EXISTING SIDEWALK EXISTING FIRE HYDRANT EXISTING WATER SERVICE EXISTING DROP INLET PROPOSED RETAINING WALL

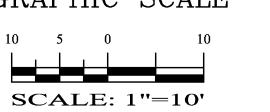
TOP OF RETAINING WALL TRW=38.00 TF=32.00 TOP OF FOOTING

TOP OF EXTENDED STEM WALL TSW=34.00 EXISTING ELEVATION X18.35

SBS CONSTRUCTION AND ENGINEERING, LLC

PROPOSED EXTENDED STEM WALL

10209 SNOWFLAKE CT., NW ALBUQUERQUE, NEW MEXICO 87114 (505)899-5570



REZA AFAGHPOUR

P.E. #11814

6	01 WINTERWOOD PL.	, S
	GRADING PLAN	

DRAWING: DRAWN BY: DATE: SHEET# 201931-GD.DWG SBR 2/10/2020